RESEARCH CENTRE

Grenoble - Rhône-Alpes

IN PARTNERSHIP WITH:

Institut national des sciences appliquées de Lyon

2021 ACTIVITY REPORT

Project-Team CHROMA

Cooperative and Human-aware Robot Navigation in Dynamic Environments

IN COLLABORATION WITH: Centre of Innovation in Telecommunications and Integration of services

DOMAIN Perception, Cognition and Interaction

THEME Robotics and Smart environments

Contents

Project-Team CHROMA							
1	Team members, visitors, external collaborators						
2	Overall objectives 5 2.1 Origin of the project 5 2.2 Research themes 5						
3	Research program 3.1 3.1 Introduction 3.2 Perception and Situation Awareness 3.3 Decision Making						
4	II CONTRACTOR CONTRACTOR						
5	Social and environmental responsibility 14 5.1 Footprint of research activities 14 5.2 Impact of research results 14						
6	Highlights of the year6.1 Awards6.2 New projects						
7	7.1 New software 7.1.1 CMCDOT. 7.1.2 Ground Elevation and Occupancy Grid Estimator (GEOG - Estimator) 7.1.3 Zoe Simulation 7.1.4 Hybrid-state E* 7.1.5 Pedsim_ros_AV 7.1.6 S-NAMO-SIM 7.1.7 SimuDronesGR 7.1.8 spank	15 15 16 16 17 17 18 18 18 18					
8	 8.1 Bayesian Perception 8.1.1 Extension of the CMCDOT framework to 3D Semantic Occupancy Grids 8.1.2 Cooperative Perception with Dynamic Occupancy Grids 8.1.3 Integration of environment motion prediction in the collision avoidance system 8.1.4 Augmented Reality tools for advanced automotive software testing 8.1.5 Development of an industrial AIV, light perception and navigation systems 8.1.6 Validation of AI-based algorithms in autonomous vehicles 8.2 Situation Awareness & Decision-making for Autonomous Vehicles 8.2.1 Situation Understanding and Motion Forecasting 8.2.2 Fusing Event-based and RGB camera for Robust Object Detection in Adverse Conditions 8.2.3 Frustum-PointPillars: A Multi-Stage Approach for 3D Object Detection using RGB Camera and LiDAR 8.2.4 STADIE-Net: Stagewise Disparity Estimation from Stereo Event-based Cameras 8.2.5 Predicting Future Occupancy Grids in Dynamic Environment with Spatio-Temporal 	 19 19 19 20 21 21 22 23 24 24 25 25 					

			Panoptic Grid generation from monocular camera images	
			Real-time Collision Risk Estimation based on Stochastic Reachability Spaces	
			st state estimation (Sensor fusion)	
	8.4		on-planning in dense pedestrian environments	
			Modelling crowds and autonomous vehicles using Extended Social Force Models	
			Proactive Navigation for navigating dense human populated environments	
	8.5		e planning and learning for robot navigation	
			Deep-Learning for task-based motion planning	
			Navigation Among Movable Obstacles: extension to multi-robot and social constraints	
	8.6	Swarr	n of UAVs: control, optimization and communication	
		8.6.1	Multi-UAV Exploration and Visual Coverage of 3D Environments	
		8.6.2	Controlled mobility & communication optimization in swarm of UAVs	
			Decentralized control of swarm of UAVs: Flocking models	
	8.7	Multi	-Agent Sequential Decision-Making under Uncertainty	33
		8.7.1	Optimally solving zero-sum games using centralized planning for decentralized control theory	33
		8.7.2	HSVI fo zs-POSGs using Concavity, Convexity and Lipschitz Properties	33
		8.7.3	Optimally Solving Decentralized POMDPs Under Hierarchical Information Sharing	33 34
				34 34
		8.7.4 8.7.5	e de la construcción de	34 35
				55
		8.7.6	Neural Network Assisted Feedback Linearization Control for Quadrotor Flight with	25
		8.7.7	*	35
		0.1.1	Locally Asymptotically Stable Deep Actor-Critic Algorithms For Quadratic Cost Set-	25
		070		35
		8.7.8	Reinforcement Learning Policies With Local LQR Guarantees For Nonlinear Discrete-	20
	0.0	Const		36
	8.8		raint Optimisation problem	
			Constraint Programming	
			Multi-Robot Path Planning with cable constraints	
			Vehicle routing problems	
9			ontracts and grants with industry	37
	9.1		ral contracts with industry	
			Toyota Motor Europe (2006 - 2022)	
			Sumitomo Electric Industries (2020-22)	
	9.2		ral grants with industry	
			Renault (2019 - 2022)	38
		9.2.2	IRT Nanoelec – Security of Autonomous Vehicles project (2018 - 2020), Security of Industrial Robotics (2021-2023)	38
10			ips and cooperations	38
	10.1		pean initiatives	38
	10.0		1)	38
	10.2			39
				39
			Grand Defis	41
			FUI Projects	41
			1)	41
	10.3	Regio	nal initiatives	42
11		emina		42
	11.1		oting scientific activities	42
			0	42
		11.1.2	Scientific events: selection	42
		11.1.3	Journal	43

11.1.4 Invited talks	43
11.1.5 Leadership within the scientific community	44
11.1.6 Scientific expertise	44
11.1.7 Research administration	44
11.2 Teaching - Supervision - Juries	44
11.2.1 Supervision	45
11.2.2 Juries	46
11.3 Popularization	46
11.3.1 Articles and contents	46
12 Scientific production	46
12.1 Major publications	46
12.2 Publications of the year	
12.3 Other	50
12.4 Cited publications	51

Project-Team CHROMA

Creation of the Project-Team: 2017 December 01

Keywords

Computer sciences and digital sciences

- A1.3.2. Mobile distributed systems
- A1.5.2. Communicating systems
- A2.3.1. Embedded systems
- A3.4.1. Supervised learning
- A3.4.2. Unsupervised learning
- A3.4.3. Reinforcement learning
- A3.4.4. Optimization and learning
- A3.4.5. Bayesian methods
- A3.4.6. Neural networks
- A3.4.8. Deep learning
- A5.1. Human-Computer Interaction
- A5.4.2. Activity recognition
- A5.4.4. 3D and spatio-temporal reconstruction
- A5.4.5. Object tracking and motion analysis
- A5.4.6. Object localization
- A5.4.7. Visual servoing
- A5.10.2. Perception
- A5.10.3. Planning
- A5.10.4. Robot control
- A5.10.5. Robot interaction (with the environment, humans, other robots)
- A5.10.6. Swarm robotics
- A5.10.7. Learning
- A5.11.1. Human activity analysis and recognition
- A6.1.2. Stochastic Modeling
- A6.1.3. Discrete Modeling (multi-agent, people centered)
- A6.2.3. Probabilistic methods
- A6.2.6. Optimization
- A6.4.1. Deterministic control
- A6.4.2. Stochastic control
- A6.4.3. Observability and Controlability
- A6.4.6. Optimal control
- A8.2. Optimization

- A8.2.1. Operations research
- A8.2.2. Evolutionary algorithms
- A8.11. Game Theory
- A9.2. Machine learning
- A9.5. Robotics
- A9.6. Decision support
- A9.7. AI algorithmics
- A9.9. Distributed AI, Multi-agent
- A9.10. Hybrid approaches for AI

Other research topics and application domains

- B5.2.1. Road vehicles
- B5.6. Robotic systems
- B7.1.2. Road traffic
- B8.4. Security and personal assistance

1 Team members, visitors, external collaborators

Research Scientists

- Ozgur Erkent [Inria, Starting Research Position, until May 2021]
- Christian Laugier [Inria, Emeritus, HDR]
- Agostino Martinelli [Inria, Researcher, from Aug 2021]
- Alessandro Renzaglia [Inria, Researcher, from Oct. 2021]
- David Sierra Gonzalez [Inria, Starting Research Position]

Faculty Members

- Olivier Simonin [Team leader, INSA Lyon, Professor, HDR]
- Jilles Dibangoye [INSA Lyon, Associate Professor]
- Christine Solnon [INSA Lyon, Professor, HDR]
- Anne Spalanzani [Univ Grenoble Alpes, Associate Professor, HDR]

Post-Doctoral Fellows

- Luc Libralesso [Université Clermont Auvergne, until Aug 2021]
- Wenqian Liu [Inria, from Nov 2021]

PhD Students

- Edward Beeching [UBISOFT, from Apr 2021 until Jul 2021]
- Edward Beeching [Inria]
- Alexandre Bonnefond [Inria]
- Esteban Carvalho [Univ Grenoble Alpes]
- Aurelien Delage [INSA Lyon]
- Niranjan Deshpande [Inria, until Oct 2021]
- Manuel Diaz Zapata [Inria]
- Leon Fauste [Univ Grenoble Alpes, from Oct 2021]
- Romain Fontaine [INSA Lyon]
- Jean Baptiste Horel [Inria, from Apr 2021]
- Maria Kabtoul [Inria, Until 12/2021]
- Xiao Peng [INSA Lyon]
- Mihai-Ioan Popescu [INSA Lyon, until Sep 2022]
- Manon Prédhumeau [Univ Grenoble Alpes, until Nov 2021]
- Benoit Renault [INSA Lyon, until Sept 2022]
- Loic Rouquette [INSA Lyon]
- Luiz Serafim Guardini [Renault, CIFRE]
- Samuele Zoboli [INSA Lyon]

Technical Staff

- Albert Albert [INSA Lyon, Engineer]
- Rabbia Asghar [Inria, Engineer]
- Vincent Dufour [Inria, Engineer]
- Thomas Genevois [Inria, Engineer]
- Andres Gomez Hernandez [Inria, Engineer, until Mar 2021]
- Andres Gonzalez Moreno [Inria, Engineer]
- Vincent Le Doze [Inria, Engineer, until Sep 2021]
- Jerome Lussereau [Inria, Engineer]
- Khushdeep Singh Mann [Inria, Engineer, from Apr 2021]
- Anshul Paigwar [Inria, Engineer, until Nov 2021]
- Alessandro Renzaglia [Inria, Engineer, until Mar 2021]
- Lukas Rummelhard [Inria, Engineer]
- Alexis Saget [Inria, Engineer, until Oct 2021]
- Amrita Suresh [Inria, Engineer]
- Abhishek Tomy [Inria, Engineer, from Apr 2021]
- Stephane d'Alu [INSA Lyon, Engineer]

Interns and Apprentices

- Jerome Arjonilla [INSA Lyon, from Feb 2021 until Aug 2021]
- Hugo Duarte [INSA Lyon, from Mar 2021 until Sep 2021]
- Unmesh Patil [Inria, until Mar 2021]
- Antoine Rochebois [INSA Lyon, from Apr 2021 until Jul 2021]
- Baris Sayil [INSA Lyon, from Mar 2021 until Aug 2021]
- Pierre Susbielle [Institut polytechnique de Grenoble, from Feb 2021 until Jul 2021]

Administrative Assistant

• Anouchka Ronceray [Inria]

External Collaborators

- Ozgur Erkent [Université Hacettepe de Ankara Turquie, from Jun 2021]
- Fabrice Jumel [École supérieure de chimie physique électronique de Lyon]
- Jacques Saraydaryan [École supérieure de chimie physique électronique de Lyon]

2 Overall objectives

2.1 Origin of the project

Chroma is a bi-localized project-team at Inria Lyon and Inria Grenoble (in Auvergne-Rhône-Alpes region). The project was launched in 2015 before it became officially an Inria project-team on December 1st, 2017. It brings together experts in perception and decision-making for mobile robotics and intelligent transport, all of them sharing common approaches that mainly relate to the field of Artificial Intelligence. It was originally founded by members of the working group on robotics at CITI lab¹, led by Prof. Olivier Simonin (INSA Lyon²), and members from Inria project-team eMotion (2002-2014), led by Christian Laugier, at Inria Grenoble. Earlier members include Olivier Simonin (Prof. INSA Lyon), Christian Laugier (Inria researcher DR, Grenoble), Anne Spalanzani (Asso. Prof. HDR, Univ. Grenoble), Jilles Dibangoye (Asso. Prof. INSA Lyon) and Agostino Martinelli (Inria researcher CR, Grenoble). On January 2020, Christine Solnon (Prof. INSA Lyon) joined the team, thanks to her transfer from LIRIS lab. to CITI lab. On October 2021, Alessandro Renzaglia (Inria researcher CR, Lyon) was recruited through the Inria researcher recruitment campaign.

The overall objective of Chroma is to address fundamental and open issues that lie at the intersection of the emerging research fields called "Human Centered Robotics" ³, "Multi-Robot Systems" ⁴, and AI for humanity.

More precisely, our goal is to design algorithms and models that allow autonomous agents to perceive, decide, learn, and finally adapt to their environment. A focus is given to unknown and humanpopulated environments, where robots or vehicles have to navigate and cooperate to fulfill complex tasks.

In this context, recent advances in embedded computational power, sensor and communication technologies, and miniaturized mechatronic systems, make the required technological breakthroughs possible.

Chroma is clearly positioned in the "Artificial Intelligence and Autonomous systems" research theme of the **Inria 2018-2022 Strategic Plan**. More specifically we refer to the "Augmented Intelligence" challenge (connected autonomous vehicles) and to the "Human centred digital world" challenge (interactive adaptation).

2.2 Research themes

To address the mentioned challenges, we take advantage of recent advances in: **probabilistic methods**, **machine learning, planning techniques, multi-agent decision making, and constrained optimisation tools.** We also draw inspiration from other disciplines such as Sociology, to take into account human models, or Physics/Biology, to study self-organized systems.

Chroma research is organized in two main axes : i) Perception and Situation Awareness ii) Decision Making. Next, we elaborate more about these axes.

- **Perception and Situation Awareness.** This theme aims at understanding complex dynamic scenes, involving mobile objects and human beings, by exploiting prior knowledge and streams of perceptual data coming from various sensors. To this end, we investigate three complementary research problems:
 - Bayesian & AI based Perception: How to interpret in real-time a complex dynamic scene perceived using a set of different sensors, and how to predict the near future evolution of this dynamic scene and the related collision risks ? How to extract the semantic information and to process it for the autonomous navigation step.
 - Modeling and simulation of dynamic environments: How to model or learn the behavior of dynamic agents (pedestrians, cars, cyclists...) in order to better anticipate their trajectories?

¹Centre of Innovation in Telecommunications and Integration of Service, see www.citi-lab.fr

²National Institute of Applied Sciences. INSA Lyon is part of Lyon Universities

³Montreuil, V; Clodic, A.; Ransan, M.; Alami, R., "Planning human centered robot activities," in Systems, Man and Cybernetics, 2007. ISIC. IEEE International Conference on , vol., no., pp.2618-2623, 7-10 Oct. 2007

⁴IEEE RAS Multi-Robot Systems multirobotsystems.org/

- Robust state estimation: Acquire a deep understanding on several sensor fusion problems and investigate their observability properties in the case of unknown inputs.
- **Decision making.** This theme aims to design algorithms and architectures that can achieve both scalability and quality for decision making in intelligent robotic systems and more generally for problem solving. Our methodology builds upon advantages of three (complementary) approaches: online planning, machine learning, and NP-hard optimization problem solving.
 - Online planning: In this theme we study planning algorithms for single and fleet of cooperative mobile robots when they face complex and dynamics environments, i.e. populated by humans and/or mostly unknown.
 - Machine learning: We search for structural properties–e.g., uniform continuity–which enable us to design efficient planning and (deep) reinforcement learning methods to solving complex single or multi-agent decision-making tasks.
 - Offline constrained optimisation problem: We design and study approaches based on Constraint Programming (CP) and meta-heuristics to solve NP-hard problems such as planning and routing problems, for example.

Chroma is also concerned with applications and transfer of the scientific results. Our main applications include autonomous and connected vehicles, service robotics, exploration & mapping tasks with ground and aerial robots. Chroma is currently involved in several projects in collaboration with automobile companies (Renault, Toyota) and some startups (see Section 4).

The team has its own robotic platforms to support the experimentation activity (see⁵). In Grenoble, we have two experimental vehicles equipped with various sensors: a Toyota Lexus and a Renault Zoe; the Zoe car has been automated in December 2016. We have also developed two experimental test tracks respectively at Inria Grenoble (including connected roadside sensors and a controlled dummy pedestrian) and at IRT Nanoelec & CEA Grenoble (including a road intersection with traffic lights and several urban road equipments). In Lyon, we have a fleet of UAVs (Unmanned Aerial Vehicles) composed of 4 PX4 Vision, 2 IntelAero and 5 mini-UAVs Crazyflies. We have also a fleet of ground robots composed of 16 Turtlebot and 3 humanoids Pepper. The platforms are maintained and developed by contractual engineers, and by Lukas Rummelhard, from SED, in Grenoble.

3 Research program

3.1 Introduction

The Chroma team aims to deal with different issues of autonomous navigation and intelligent transport: perception, decision-making and cooperation. Figure 1 schemes the different themes and sub-themes investigated by Chroma.

We present here after our approaches to address these different themes of research, and how they combine altogether to contribute to the general problem of robot navigation. Chroma pays particular attention to the problem of autonomous navigation in highly dynamic environments populated by humans and cooperation in multi-robot systems. We share this goal with other major robotic laboratories/teams in the world, such as Autonomous Systems Lab at ETH Zurich, Robotic Embedded Systems Laboratory at USC, KIT ⁶ (Prof. Christoph Stiller lab and Prof. Ruediger Dillmann lab), UC Berkeley, Vislab Parma (Prof. Alberto Broggi), and iCeiRA ⁷ laboratory in Taipei, to cite a few. Chroma collaborates at various levels (visits, postdocs, research projects, common publications, etc.) with most of these laboratories.

⁵team.inria.fr/chroma/en/plate-formes/

⁶Karlsruhe Institut fur Technologie

⁷International Center of Excellence in Intelligent Robotics and Automation Research.

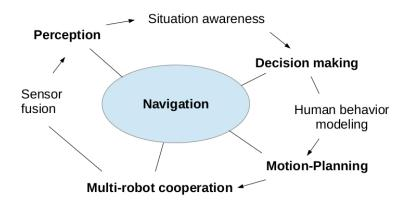


Figure 1: Research themes of the team and their relation

3.2 Perception and Situation Awareness

Project-team positioning

The team carries out research across the full (software) stack of an autonomous driving system. This goes from perception of the environment to motion forecasting and trajectory optimization. While most of the techniques that we develop can stand on their own and are typically tested on our experimental platforms, we slowly move towards their complete integration. This will result in a functioning autonomous driving software stack. Beyond that point, we envision to focus our research on developing new methods that improve the individual performance of each of the stack's components, as well as the global performance. This is alike to how autonomous driving companies operate (e.g. Waymo, Cruise, Tesla). The research topics that we explore are addressed by a very long list of international research laboratories and private companies. However, in terms of scope, we find the research groups of Prof. Dr.-Ing. Christoph Stiller (KIT), Prof. Marcelo Ang (NUS), Prof. Daniela Rus (MIT) and Prof. Wolfram Burgard (TRI California) to be the closest to us; we have active interconnections with these research groups (e.g. in the scope of the IEEE RAS Technical Committee AGV-ITS we are co-chairing any of the related annual Workshops). At the national level, we are cooperating in the framework of several R&D projects with UTC, Institut Pascal Clermont-Ferrand, University Gustave Eiffel, and the Inria Teams RITS, Acentauri and Convecs. Our main research originality relies in the combination of Bayesian approaches, AI technologies, Human-Vehicle interactions models, Robust State Estimation formalism, and a mix of Real experiments and Formal methods for validating our technologies in complex real world dynamic scenarios.

Our research on visual-inertial sensor fusion is closely related to the research carried out by the group of Prof. Stergios Roumeliotis (University of Minnesota) and the group of Prof. Davide Scaramuzza (University of Zurich). Our originality in this context is the introduction of closed-form solutions instead of filter-based approaches.

Scientific achievements

1. Bayesian & AI based Environment Perception and Forecasting

In order to be able to operate in a dynamic environment surrounded by humans or other robots, an autonomous system needs to Perceive, Understand and Forecast any changes of its surroundings. We have investigated the perception task from different angles, most of them with the shared nexus of involving both Bayesian approaches and Deep Learning models.

Bayesian Perception: The team's work on Bayesian approaches has given rise over the last decade to numerous publications and to some patents and licensed software⁸. Over the past 4 years, we have focused on collision risk assessment, safe navigation and semantic processing issues, with a strong emphasis on the integration and the validation of our technologies on real-time experimental platforms.

⁸See www.mdpi.com/1424-8220/17/2/344 for a review of Bayesian Occupancy Filter approaches, and [44] for an overview of the Chroma team activities in this field

The new results gave rise to the filing of two patents and to a transfer of technology with a French SME and with a Japanese international company (R&D work still ongoing). The main advances relate to (1) the generalization of the principle of Bayesian fusion in order to be able to integrate connected sensors located outside the ego-vehicle (infrastructure or other vehicles), (2) new real-time methods allowing to better estimate the risks of collision and make navigation safer (including path planning), and (3) experimental validation principle combining real tests, synchronized simulated environments (augmented reality principle) and formal methods [50, 80, 91, 49]. A new PhD thesis addressing the subject of validating AI-based perception components in autonomous vehicles, with a particular focus on formal validation methods, has started in 2021 in cooperation with the Inria Convecs team (funding: French project PRISSMA).

Situation awareness & Environment Forecasting: In addition to the above-mentioned work, we have developed AI-based methods for extracting the semantic information of observed scenes [77, 76, 78, 105]. In particular, we have developed hybrid methods for 3D object detection [93, 109][24], semantic mapping of the environment from a top-view [66, 67, 68] and ground plane estimation and segmentation [92]. We have likewise investigated the use of domain adaptation techniques to mitigate the degradation of some of the previous algorithms across different weather conditions [65, 62] and sensor modalities [105]. In terms of environment forecasting, two PhD theses were dedicated to the task of predicting the future behavior of surrounding traffic [48, 106]. The first of them targeted road intersections; the second focused on highway scenarios and leveraged a behavioral model learned from driving demonstrations [107] to cope with the long-term prediction horizon necessary for highways. Both theses also explored how to integrate the forecasting models into a behavioral planning framework [108]. In addition to these forecasting models, we have also carried out research on localization [47], tracking [20], detection of abnormal behaviors [118], and contextualization of complex risk mitigation scenarios [104]. A new PhD thesis addressing the subject of "Hybrid Sensor fusion" was launched in 2021 (funding: EU CPS4EU).

2. Modeling and simulation of dynamic environments

Modeling pedestrian's behaviors with a limited amount of data is a challenge. In Pavan Vasishta's PhD and the ANR Valet project, we proposed to learn typical pedestrian behavior using HMM, starting from prior knowledge itself derived from the JJ Gibson's sociological principles of "Natural Vision" and "Natural Movement". The work assumes that there are some parts of the observed scene which are more attractive to pedestrians and some areas, repulsive [113].

Pedestrians simulation. We studied the behavior of pedestrians in a shared space with an autonomous vehicle by modeling and simulating realistic pedestrian behavior. Our approach integrates empirical observations and concepts from social science into an agent-based model and simulator for an application in robotics. At each step, the proposed model has been evaluated and validated through simulations of many scenarios and comparisons with real-world data. Then we proposed the simulator SPACiSS, "Simulator for Pedestrians and an Autonomous Car in Shared Spaces", an open source simulator based on the *PedSim* framework that can simulate interactions between pedestrians and vehicles in different shared space scenarios. With the integration in the ROS framework, commonly used in robotics, the software is designed as an environment to test autonomous navigation systems [95, 96][27, 14].

Robots in human flows. Another work, led by J. Saraydaryan, was conduced on simulating pedestrians and mobile robots in indoor environments, by extending *PedSim*. This work aimed to simulated scenarios where robots perceive and map human flows and compute paths by exploiting such information (in the cost-function of A* algorithm) [102] [72].

3. Robust State Estimation

Our investigations have been in the framework of the following two fundamental problems: (i) the visual and inertial sensor fusion problem, and (ii) the unknown input observability problem. Regarding the former, our activity was the follow-up of our previous research on this domain, published in [87], [83], and [75]. We extended the above results to the cooperative case (in particular, we studied the case of two agents). First, we proved the equivalence between the cooperative visual-inertial sensor fusion problem and a Polynomial Equation System (PES) [88]. The power of this equivalence is twofold. From one side, it allowed us to obtain its analytical solution [82]. In other words, we obtained the closed-form solution of this important problem and, as a result, we were able to determine the state without the need of an initialization. The analytical solution was obtained by using the method based on the Macaulay resultant

matrices developed by the AROMATH team at INRIA Sophia Antipolis [111]. This solution, that is the exact solution of the cooperative visual and inertial sensor fusion problem in the case of two agents, was published in [82]. From another side, the theoretical study of the PES, allowed us to obtain fundamental insights into all the structural properties of the problem [84]. The usefulness of this analysis has also been illustrated with simulations.

Regarding the second problem, i.e., the unknown input observability problem, we provided a fundamental new result. This problem was introduced and firstly investigated during the sixties and has remained unsolved for 50 years. During the last five years, we have obtained the analytic solution of this fundamental open problem. Very surprisingly, the complexity of this solution is comparable to the complexity of the standard method to check the state observability in the case without unknown inputs (i.e., the observability rank condition). On the other hand, the analytic derivations and all the proofs necessary to analytically derive the new solution and its convergence properties and to prove its general validity are very complex and they are extensively based on the Ricci calculus with tensors. The analytic criterion becomes much easier for driftless systems and in the presence of a single unknown input. The solution of this simple case (driftless systems and in the presence of a single unknown input) is given in [81]. Due to its complexity, the general solution was published in a book [86].

Collaborations

- Main long-term industrial collaborations: IRT Nanoelec & CEA ~10 years), Toyota Motor Europe (~12 years, R&D center Zaventen-Brussels), Renault (~10 years), SME Easymile (~3 years), Sumitomo Japan (started in 2019), Iveco (3 years in the framework of STAR project). These collaborations are funded either by Industry or by National, Regional or European projects. The main outputs are common publications, softwares development, patents or technological transfers. Two former doctoral students of our team were recruited some years ago by respectively TME Zaventen and Renault R&D centers.
- Main academic collaborations: Institut Pascal Clermont-Ferrand, University Compiegne (UTC), University Gustave Eiffel, several Inria Teams (RITS, Acentauri, Convecs, Rainbow). These collaborations are most of the time conducted in the scope of various National R&D projects (FUI, PIA, ANR, etc.). The main outputs are scientific and software exchanges. In addition, we had a fruitful collaboration with B. Mourrain from the Inria-Aromath team. The goal was to find the analytical solution of a polynomial equation system that fully characterizes the cooperative visual-inertial sensor fusion problem with 2 agents.
- International cooperation for scientific exchanges and IEEE scientific events organization, e.g. NUS & NTU Singapore, Peking University, TRI Mountain View, KIT Karlsruhe, Coimbra University. We have constantly interacted with Prof. D. Scaramuzza from the university of Zurich to make our findings in visual inertial sensor fusion more usable in a realistic context (e.g., for the autonomous navigation of drones).

3.3 Decision Making

Project-team positioning

In his reference book *Planning algorithms*[79], S. LaValle discusses the different dimensions that make the motion-planning a complex problem, which are the number of robots, the obstacle regions, the uncertainty of perception and action, and the allowable velocities. In particular, it is emphasized that multiple robot planning in complex environments are NP-hard problems which implies that exact approaches have exponential time complexities in the worst case (unless P=NP) Moreover, dynamic and uncertain environments, as human-populated ones, expand this complexity. In this context, we aim at scaling up decision-making in human-populated environments and in multi-robot systems, while dealing with the intrinsic limits of the robots and machines (computation capacity, limited communication). To address these challenges, we explore new algorithms and AI architectures following three directions: online (or real-time) planning, machine learning to adapt to the complexity of uncertain environments, and combinatorial optimization to deal with offline constrained problems. Combining these approaches,

seeking to scale up them, and also evaluating them with real platforms are also elements of originality of our work.

We share these goals with other laboratories/teams in the world, such as the Mobile Robotics Laboratory and Intelligent Systems "IntRoLab" at Sherbrooke University (Montreal) led by Prof. F. Michaud, the Learning Agents Research Group (LARG) within the AI Lab at the University of Texas (Austin) led by Prof. P. Stone, the Autonomous Systems Lab at ETH Zurich (Switzerland) led by R. Siegwart, the Robotic Sensor Networks Lab at the University of Minnesota (USA) led by Prof. V. Isler, and the Autonomous Robots Lab at NTNU (Norway) to cite a few. At Inria, we share some of the objectives with the LARSEN team in Nancy (multi-agent machine learning, multi-robot planning) and the RAINBOW team in Rennes (multi-UAV planning). We have also collaborations with the ACENTAURY team, in Sophia Antipolis, about autonomous navigation among humans. In France, among other labs involved on similar subjects, we can cite the LAAS (CNRS, Toulouse), the ISIR lab (CNRS, Paris Sorbonne Univ.) and the MAD team in Caen University. In the more generic domain of problem solving, we can mention the TASC team at LS2N (Nantes), the CRIL lab (Lens) and, at the international level, we can cite the Insight Centre for Data Analytics (Cork, Ireland).

Scientific achievements

1. Online Planning

In this theme, we address online planning when robots/vehicles/UAVs have to navigate or work in complex and generally unknown environments. The challenge comes from the necessity for entities to decide actions in real time and with limited information. Hereafter we present our main results following different problem contexts.

Social and ethic navigation

We investigated new methods to build safe and socially compliant trajectories among humans using models of behaviors presented in Axis I. A focus on navigation of an autonomous vehicle among crowds has been done were there is no free space to plan a safe trajectory (M. Kabtoul's PhD, ANR Hianic Project). We proposed a solution that is a proactive social navigation framework. The system is based on the idea of the coupled navigation behavior between the pedestrian and the vehicle in shared spaces. The system takes into account the cooperative nature of human behavior and exploits it to explore new navigation options, and navigate the shared space "proactively" [74, 73]. We obtained promising results using the SPACISS simulator previously described. We also investigated ethic navigation when an autonomous vehicle cannot avoid a collision with an object or a vulnerable road user (L. Serafim Guardini's PhD). We exploit accidentology data where each class of object or agent presents an injury probability with respect to the impact speed and ethical/economical/political factors. Our method generates a cost map containing a collision probability along with its associated risk of injury, which are used to plan trajectories with the lowest risk [104].

We also investigated another navigation problem, which is NAMO (Navigation Among Movable Obstacles). We extended NAMO in two directions considering social constraints when robots move obstacles (B. Renault's PhD). First, we examined where obstacles should be optimally moved with regards to space access (called Social-NAMO). We derived new spatial cost functions and NAMO algorithms preserving accesses [97]. Second, we generalized the problem to n robots (called MR-NAMO). We proposed a local coordination strategy exploiting Social-NAMO rearrangement properties and offering online efficient plans (under review). For evaluation, we developped a simulator (S-NAMO-SIM) that we share with the communauty.

Multi-robot exploration

An important part of our research is focused on designing new online planning solutions for multirobot systems to accomplish exploration and observation gathering tasks in complex and dynamic environments. Problems related to computational and communication constraints are here crucial, and distributed approaches are fundamental to overcome them and obtain robust solutions.

Following these goals, a particular attention has been given to the exploration/mapping of 3D environments with a team of aerial vehicles, for which we presented a new decentralized solution based on the combination of a stochastic optimization approach with a more classic strategy that exploits frontier points [100]. In [99], we then showed how this approach is part of a more general formulation that can deal with the optimal deployment coverage as well, for which we also studied the impact of an offline initialization step based on very partial information on the environment. Stochastic-based planning methods have been also exploited to propose a new source seeking strategy [98]. This solution is based on robust estimations of the signal gradient obtained by the robots while exploring the environment in predefined symmetric formations [56] and that are then used to bias a correlated random walk that guides the robots.

Connected to this subject, we also investigated multi-robot strategies to cover complex scenes/ environments, by introducing multi-resolution maps. This concerned human activity observation by a set of ground robots ([89]) and more recently inspection of large structures with aerial robots (in the framework of the European project BugWright2, in collaboration with LSL, Austria).

Swarm navigation

In the context of self-reorganized systems, or swarm robotics, we explore how collective navigation can be defined and adapted to fleets of communicating robots. In A. Bonnefond's PhD, we studied flocking models, where each agent communicates locally its speed and position, and by simulating radio propagation we examined how obstacles impact the flocking robustness. Then we extended and combined two standard models, Olfati-Saber and Vásárhelyi, to improve their ability to stay connected while evolving in environments with different obstacle distributions [17]. This work is supported by the Inria/DGA Dynaflock project and by the national Equipex+ TIRREX infrastructure. Related to this work, we address Controled Mobility where navigation must take into account the need of maintaining the fleet connectivity. In R. Grunblatt's PhD, we proposed a distributed algorithm that optimizes communication in a swarm of UAVs by changing their antenna orientation online [13]. This work is continued in the ANR CONCERTO project.

2. Machine Learning

Machine learning techniques for decision-making are autonomous algorithms for computing behaviors, also called policies or strategies, which describe what action an agent should take when at a given state. Learning to act in complex environments requires knowledge about the structure of underlying decision-making problems. We contribute in revealing insightful underlying structures, exploiting them within existing or customized algorithms, and showing they improve performances in a wide variety of decision-making problems. For instance, optimal policies may have concise representations of their mental states, e.g., sufficient statistics, ego-centric neural-network architectures.

In the context of POMDPs⁹, dec-POMDPs, zs-POSGs¹⁰, and st-POSGs, we have identified a unified framework for solving these problems [64]. Our methodological framework splits into five steps. First, we have shown that all these problems are convertible into a single problem called a common-knowledge game [64]. Then, we recast the (possibly discrete) problem into a continuous one. Furthermore, we establish uniform continuity properties for general and hierarchical dec-POMDPs. We proved that optimal value functions for general and hierarchical dec-POMDPs are PWLC [64, 117]. We also established optimal value functions for general zs-POSGs that are Lipschitz continuous [57, 58]. Finally, we designed planning algorithms for games against Nature [69], pure competitive games [12], as well as for pure cooperative games [64]. We extended exact and deep reinforcement learning algorithms for general dec-POMDPs [64]. We finally conducted applications of deep reinforcement along two main directions: autonomous transportation systems [55]; and automatic control systems [30].

Creating agents capable of high-level reasoning based on structured memory was the main topic of C. Wolf during its Inria "delegation" in Chroma (2017-19). In the PhD thesis of E. Beeching we proposed EgoMap, a spatially structured metric neural memory architecture in deep reinforcement learning. Through visualizations, the agent learns to map relevant objects in its spatial memory without any supervision purely from reward, see [53] (ICPR), [52] (ECCV) and [51] (ECML). In late 2019, C. Wolf obtained the AI Chair "REMEMBER", involving O. Simonin and J. Dibangoye from Chroma and L. Matignon from LIRIS lab/Univ Lyon 1. In this context, the PhD of P. Marza proposes to use an implicit representation of the environment to navigate towards targets. Neural fields are a recent category of approaches where the geometry, and eventually the semantics, of a 3D scene are encapsulated into the weights of a trained neural network.

⁹Partially Observable Markov Decision Processes, dec: decentralized

¹⁰Partially Observable Stochastic Games, zs: 2-player zero-sum

As mentioned in Axis I, making appropriate decisions for safe robot / vehicle navigation is highly dependent on the results of the perception step. Indeed, the critical elements of a complex dynamic scene must first be extracted, classified and tracked in real time, by combining Bayesian and AI approaches to build "semantic grids" [36] [37, 66, 65]. Two types of decision-making based on RL were developed for autonomous driving on highways and road junctions respectively, as part of the doctoral theses of David Sierra-Gonzalez [106] and Mathieu Barbier [48].

A last activity concerns our involvement in the *RoboCup*¹¹ competition. In 2017 we founded the *LyonTech* team¹² to participate to the RoboCup@Home challenge within the Pepper league. We worked on learning and integrating high-level functionalities such as object and people recognition, mapping and planning in indoor environments (see [71]). We reached the 5th place in 2018, the 3rd place in 2019, the 2d place in 2021, and awarded the best scientific paper at the RoboCup conference in 2019 [103].

3. Offline constrained optimisation problems

In this theme, we study and design algorithms for solving NP-hard constrained optimization problems (COPs) such as vehicle routing problems, or multi-agent path finding problems. We more particularly study approaches based on Constraint Programming (CP), that provides declarative languages for describing these problems by means of constraints, and generic algorithms for solving them by means of constraint propagation.

In the context of the European project BugWright2 and the PhD thesis of Xiao Peng (started in Nov. 2020), we study a new multi-agent path finding problem for tethered robots, that are attached with cables to anchor points. In [26], we show how to compute bounds for this problem by solving well known assignment problems, and we introduce a CP model for solving the problem to optimality. In [94], we extend this approach to the case of non point-sized robots.

In the context of the PhD thesis of Romain Fontaine (started in Oct. 2020), we study vehicle routing problems with time-dependent cost functions (such that travel times between locations to visit may change along the day), and we design new solving approaches based on an anytime extension of A* [70]. We study the impact of time-window constraints on the satisfiability and the difficulty of routing problems in [28].

Besides planning and routing problems which are at the core of Chroma topics, we also investigate the interest of using CP solvers for solving cryptanalysis problems [23].

Collaborations

- Social navigation: collaboration with Julie Dugdale and Dominique Vaufreydaz, Asso. Prof. at LIG Laboratory and with Prof. Philippe Martinet from Acentori Inria team (common PhD students and projects: ANR VALET and ANR HIANIC).
- Multi-robot exploration: Prof. Cedric Pradalier from GeorgiaTech Metz/CNRS (France) leading the European project BugWright2 Prof. Luca Schenato from University of Padova (Italy).
- Swarm of UAVs: Prof. Isabelle Guérin-Lassous from LIP lab/Inria DANTE team (common PhD students and projects: ANR CONCERTO, INRIA/DGA DynaFlock) Research Director Isabelle Fantoni from CNRS/LS2N Lab in Nantes (common projects: ANR CONCERTO, Equipex TIRREX) Dr. Melanie Schranz, senior researcher at LakeSide Lab, Austria (BugWright2 project).
- Machine Learning: strong collaborations with Christian Wolf, Naver Labs Europe & LIRIS lab/INSA¹³ (common PhD students and projects: ANR DELICIO, ANR AI Chair REMEMBER) and with Laetitia Matignon, Asso. Prof. at LIRIS lab/Univ Lyon 1 (common projects and Phd/Master students) Akshat Kumar, Asso. Prof. at School of Computing and Information Systems (Singapore) Abdallah Saffidine, Research Asso. at University of New South Wales (Sydney) Prof. Stéphane Canu at INSA Rouen Olivier Buffet, Vincent Thomas and François Charpillet, Inria researchers in LARSEN team, Nancy (common publications and project ANR PLASMA).

¹¹RoboCup is an annual international robotics competition proposed and founded in 1996 by a group of university professors (the major competition of Robotics in the world) www.robocup.org/.

¹²robocup-lyontech.github.io

¹³Christian Wolf has just joined Naver Labs Europe in January 2022, leaving LIRIS & INSA Lyon.



Figure 2: Most of the Chroma platforms: the equipped Toyota Lexus, the autonomous version of the Renault Zoe car, the Pepper humanoid, the PX4-Vision UAV.

- Semantic grids for autonomous navigation: Collaboration with Toyota Motor Europe (TME), R&D center Zaventen (Brussels). R&D contracts, common publications and patents.
- Constrained optimization: Omar Rifki (Post-doc) and Thierry Garaix (Ass. Prof) at LIMOS Ecole des Mines de Saint Etienne — Pascal Lafourcade and François Delobel, Asso. Prof. at LIMOS Université Clermont-Ferrand.

4 Application domains

4.1 Introduction

Applications in Chroma are organized in two main domains : i) Future cars and transportation of persons and goods in cities, ii) Service robotics with ground and aerial robots. These domains correspond to the experimental fields initiated in Grenoble (eMotion team) and in Lyon (CITI lab). However, the scientific objectives described in the previous sections are intended to apply equally to these applicative domains. Even if our work on Bayesian Perception is today applied to the intelligent vehicle domain, we aim to generalize to any mobile robots. The same remark applies to the work on multi-agent decision making. We aim to apply algorithms to any fleet of mobile robots (service robots, connected vehicles, UAVs). This is the philosophy of the team since its creation.

4.2 Future cars and transportation systems

Thanks to the introduction of new sensor and ICT technologies in cars and in mass transportation systems, and also to the pressure of economical and security requirements of our modern society, this application domain is quickly changing. Various technologies are currently developed by both research and industrial laboratories. These technologies are progressively arriving at maturity, as it is witnessed by the results of large scale experiments and challenges such as the Google's car project and several future products announcements made by the car industry. Moreover, the legal issue starts to be addressed in USA (see for instance the recent laws in Nevada and in California authorizing autonomous vehicles on roads) and in several other countries (including France).

In this context, we are interested in the development of ADAS ¹⁴ systems aimed at improving comfort and safety of the cars users (e.g., ACC, emergency braking, danger warnings), of Fully Autonomous Driving functions for controlling the displacements of private or public vehicles in some particular driving situations and/or in some equipped areas (e.g., automated car parks or captive fleets in downtown centers or private sites), and of Intelligent Transport including optimization of existing transportation solutions.

Since about 8 years, we are collaborating with Toyota and with Renault-Nissan on these applications (bilateral contracts, PhD Theses, shared patents), but also recently with Volvo group (2016-20). We are also strongly involved (since 2012) in the innovation project Perfect then now Security for autonomous vehicle of the IRT ¹⁵ Nanoelec (transportation domain). Since 2016, we have been awarded two European

¹⁴Advanced Driver Assistance Systems

¹⁵Institut de Recherche Technologique

projects (the "ENABLE" H2020 ECSEL project ¹⁶ and the "CPS4EU" H2020 ECSEL project) involving major European automotive constructors and car suppliers. In these projects, Chroma is focusing on the embedded perception component (models and algorithms, including the certification issue). Chroma (A. Spalanzani) led also the ANR Hianic (2018-21) dealing with pedestrian-vehicle interaction for a safe navigation.

In this context, Chroma has two experimental vehicles equipped with various sensors (a Toyota Lexus and a Renault Zoe., see. Fig. 2), which are maintained by Inria-SED ¹⁷ and that allow the team to carry out experiments in realistic traffic conditions (Urban, road and highway environments). The Zoe car has been automated in December 2016, through our collaboration with the team of P. Martinet (IRCCyN Lab, Nantes), that allow new experiments in the team.

4.3 Service robotics with ground and aerial robots

Service robotics is an application domain quickly emerging, and more and more industrial companies (e.g., IS-Robotics, Samsung, LG) are now commercializing service and intervention robotics products such as vacuum cleaner robots, drones for civil applications, entertainment robots, etc. One of the main challenges is to propose robots which are sufficiently robust and autonomous, easily usable by non-specialists, and marked at a reasonable cost. We are involved in developing fleet of ground robots and aerial ones, see Fig. 2. Since 2016, we study solutions for 3D observation/exploration of complex scenes or environments with a fleet of UAVs (eg. BugWright2 H2020 project, Dynaflock Inria/DGA project) or ground robots (COMODYS FIL project [89]).

A more recent challenge for the coming decade is to develop robotized systems for assisting elderly and/or disabled people. In the continuity of our work in the IPL PAL ¹⁸, we aim to propose smart technologies to assist electric wheelchair users in their displacements and also to control autonomous cars in human crowds (see Figure 8 for illustration). This concerns our recent "Hianic" ANR project. Another emerging application is humanoid robots helping humans at their home or work. In this context, we address the problem of NAMO (Navigation Among Movable Obstacles) in indoor environments (see PhD of B. Renault started on 2018). More generally we address navigation and object search with humanoids robots such as Pepper, in the context of the RoboCup-Social League competition.

5 Social and environmental responsibility

5.1 Footprint of research activities

- Due to the Covid, the vast majority of our trips for PhD defenses and for selection committees were replaced by videoconferences in 2021. While there is no question of systematizing the use of videoconferences, we changed our habits to offer a real alternative and seek a better compromise between environmental impact and user-friendliness.
- Some of our research topics involve high CPU usage. Some researchers in the team use the Grid5000 computing cluster, which guarantees efficient management of computing resources and facilitates the reproducibility of experiments. Some researchers in the team keep a log summarizing all the uses of computing servers in order to be able to make statistics on these uses and assess their environmental footprint more finely.

5.2 Impact of research results

 Romain Fontaine's thesis aims to develop algorithms for the efficient optimization of delivery rounds in the city. Our work is motivated by taking into account environmental constraints, set out in the report "Assurer le fret dans un monde fini" from The Shift Project (theshiftproject.org/wpcontent/uploads/2022/03/Fret_rapport-final_ShiftProject_PTEF.pdf)

¹⁶ENABLE-S3: European Initiative to Enable Validation for Highly Automated Safe and Secure Systems.

¹⁷Service Expérimentation et Développement

¹⁸Personnaly Assisted Living

- Léon Fauste's thesis focuses on the design of a decision support tool to choose the scale when relocating production activities (work in collaboration with the Inria STEEP team). This resulted in a publication in collaboration with STEEP at ROADEF [32] and the joint organization of a workshop on the theme "Does techno-solutionism have a future?" during the Archipel conference which will be organized in June 2022 (archipel.inria.fr/).
- Some of us are strongly involved in the development of INSA Lyon training courses to integrate DDRS issues (Christine Solnon is a member of the CoPil and the GTT on environmental and social digital issues). This participation feeds our reflections on the subject.

6 Highlights of the year

6.1 Awards

- Manon Prédhumeau (PhD stud.) won the best student paper of the AAMAS 2021 conf. [27]
- Pierre Marza (PhD stud.) won the MultiON Challenge at CVPR2021 Embodied AI Workshop¹⁹
- **Christian Laugier** has been elevated to the grade of **IEEE Senior Member** in August 2021 (nomination and support of three recognized scientists).

6.2 New projects

- **ANR "MaestrIoT"** (Multi-Agent Trust Decision Process for the Internet of Things). Started on Dec. 2021.
- **Grand Defi "PRISSMA"** (Plateforme de Recherche et d'Investissement pour la Sûreté et la Sécurité de la Mobilité Autonome). Started in April 2021.
- **ANR "Annapolis"** (AutoNomous Navigation Among Personal mObiLity devIceS). Will start in 2022 (project.inria.fr/annapolis/)

7 New software and platforms

7.1 New software

7.1.1 CMCDOT

Keywords: Robotics, Environment perception

Functional Description: CMCDOT is a Bayesian filtering system for dynamic occupation grids, allowing parallel estimation of occupation probabilities for each cell of a grid, inference of velocities, prediction of the risk of collision and association of cells belonging to the same dynamic object. Last generation of a suite of Bayesian filtering methods developed in the Inria eMotion team, then in the Inria Chroma team (BOF, HSBOF, ...), it integrates the management of hybrid sampling methods (classical occupancy grids for static parts, particle sets for parts dynamics) into a Bayesian unified programming formalism , while incorporating elements resembling the Dempster-Shafer theory (state "unknown", allowing a focus of computing resources). It also offers a projection system of the estimated scene in the near future, to reference potential collisions with the ego-vehicle or any other element of the environment, as well as very low cost pre-segmentation of coherent dynamic spaces (taking into account speeds). It takes as input instantaneous occupation grids generated by sensor models for different sources, the system is composed of a ROS package, to manage the connectivity of I / O, which encapsulates the core of the embedded and optimized application on GPU Nvidia (Cuda), allowing real-time analysis of the direct environment on embedded boards (Tegra X1, X2). ROS (Robot Operating System) is a set of open source tools to develop software

 $^{^{19}} www.youtube.com/watch?v=ghX5UDWD1HU\&t=9s$

for robotics. Developed in an automotive setting, these techniques can be exploited in all areas of mobile robotics, and are particularly suited to highly dynamic and uncertain environment management (e.g. urban scenario, with pedestrians, cyclists, cars, buses, etc.).

Authors: Amaury Nègre, Lukas Rummelhard, Jean-Alix David, Christian Laugier

Contact: Christian Laugier

Partners: CEA, CNRS

7.1.2 Ground Elevation and Occupancy Grid Estimator (GEOG - Estimator)

Keywords: Robotics, Environment perception

Functional Description: GEOG-Estimator is a system of joint estimation of the shape of the ground, in the form of a Bayesian network of constrained elevation nodes, and the ground-obstacle classification of a pointcloud. Starting from an unclassified 3D pointcloud, it consists of a set of expectation-maximization methods computed in parallel on the network of elevation nodes, integrating the constraints of spatial continuity as well as the influence of 3D points, classified as ground-based or obstacles. Once the ground model is generated, the system can then construct a occupation grid, taking into account the classification of 3D points, and the actual height of these impacts. Mainly used with lidars (Velodyne64, Quanergy M8, IBEO Lux), the approach can be generalized to any type of sensor providing 3D pointclouds. On the other hand, in the case of lidars, free space information between the source and the 3D point can be integrated into the construction of the grid, as well as the height at which the laser passes through the area (taking into account the height of the laser in the sensor model). The areas of application of the system spread across all areas of mobile robotics, it is particularly suitable for unknown environments. GEOG-Estimator was originally developed to allow optimal integration of 3D sensors in systems using 2D occupancy grids, taking into account the orientation of sensors, and indefinite forms of grounds. The ground model generated can be used directly, whether for mapping or as a pre-calculation step for methods of obstacle recognition or classification. Designed to be effective (real-time) in the context of embedded applications, the entire system is implemented on Nvidia graphics card (in Cuda), and optimized for Tegra X2 embedded boards. To ease interconnections with the sensor outputs and other perception modules, the system is implemented using ROS (Robot Operating System), a set of opensource tools for robotics.

Authors: Amaury Nègre, Lukas Rummelhard, Lukas Rummelhard, Jean-Alix David, Christian Laugier

Contact: Christian Laugier

7.1.3 Zoe Simulation

Name: Simulation of INRIA's Renault Zoe in Gazebo environment

Keyword: Simulation

Functional Description: This simulation represents the Renault Zoe vehicle considering the realistic physical phenomena (friction, sliding, inertia, ...). The simulated vehicle embeds sensors similar to the ones of the actual vehicle. They provide measurement data under the same format. Moreover the software input/output are identical to the vehicle's. Therefore any program executed on the vehicle can be used with the simulation and reciprocally.

Authors: Christian Laugier, Nicolas Turro, Thomas Genevois

Contact: Christian Laugier

7.1.4 Hybrid-state E*

Name: Path planning with Hybrid-state E*

Keywords: Planning, Robotics

Functional Description: Considering a vehicle with the kinematic constraints of a car and an environment which is represented by a probabilistic occupancy grid, this software produces a path from the initial position of the vehicle to its destination. The computed path may include, if necessary, complex maneuvers. However the suggested path is often the simpler and the shorter.

This software is designed to take benefit from bayesian occupancy grids such as the ones computed by the CMCDOT software.

URL: https://team.inria.fr/chroma/en/

Authors: Christian Laugier, Thomas Genevois

Contact: Christian Laugier

Partner: CEA

7.1.5 Pedsim_ros_AV

Name: Pedsim_ros_AV

Keywords: Simulator, Multi-agent, Crowd simulation, Autonomous Cars, Pedestrian

Scientific Description: These ROS packages are useful to support robotic developments that require the simulation of pedestrians and an autonomous vehicle in various shared spaces scenarios. They allow: 1. in simulation, to pre-test autonomous vehicle navigation algorithms in various crowd scenarios, 2. in real crowds, to help online prediction of pedestrian trajectories around the autonomous vehicle.

Individual pedestrian model in shared space (perception, distraction, personal space, pedestrians standing, trip purpose). Model of pedestrians in social groups (couples, friends, colleagues, family). Autonomous car model. Pedestrian-autonomous car interaction model. Definition of shared space scenarios: 3 environments (business zone, campus, city centre) and 8 crowd configurations.

Functional Description: Simulation of pedestrians and an autonomous vehicle in various shared space scenarios. Adaptation of the original Pedsim_ros model to simulate heterogeneous crowds in shared spaces (individuals, social groups, etc.). The car model is integrated into the simulator and the interactions between pedestrians and the autonomous vehicle are modeled. The autonomous vehicle can be controlled from inside the simulation or from outside the simulator by ROS commands.

URL: https://github.com/maprdhm/pedsim_ros_AV

Publications: hal-02194735, hal-02514963

Contact: Manon Prédhumeau

Participants: Manon Prédhumeau, Anne Spalanzani, Julie Dugdale, Lyuba Mancheva

Partner: LIG

7.1.6 S-NAMO-SIM

Name: S-NAMO Simulator

Keywords: Simulation, Navigation, Robotics, Planning

Functional Description: 2D Simulator of NAMO algorithms (Navigation Among Movable Obstacles) ROS compatible

Release Contributions: Creation

Author: Benoit Renault

Contact: Benoit Renault

7.1.7 SimuDronesGR

Name: Simultion of UAV fleets with Gazebo/ROS

Keywords: Robotics, Simulation

Functional Description: The simulator includes the following functionality : 1) Simulation of the mechanical behavior of an Unmanned Aerial Vehicle : * Modeling of the body's aerodynamics with lift, drag and moment * Modeling of rotors' aerodynamics using the forces and moments' expressions from Philppe Martin's and Erwan Salaün's 2010 IEEE Conference on Robotics and Automation paper "The True Role of Accelerometer Feedback in Quadrotor Control". 2) Gives groundtruth informations : * Positions in East-North-Up reference frame * Linear velocity in East-North-Up and Front-Left-Up reference frames * Linear acceleration in East-North-Up and Front-Left-Up reference frames * Orientation from East-North-Up reference frame to Front-Left-Up reference frame (Quaternions) * Angular velocity of Front-Left-Up reference frame expressed in Front-Left-Up reference frame. 3) Simulation of the following sensors : * Inertial Measurement Unit with 9DoF (Accelerometer + Gyroscope + Orientation) * Barometer using an ISA model for the troposphere (valid up to 11km above Mean Sea Level) * Magnetometer with the earth magnetic field declination * GPS Antenna with a geodesic map projection.

Release Contributions: Initial version

Author: Vincent Le Doze

Contact: Vincent Le Doze

Partner: Insa de Lyon

7.1.8 spank

Name: Swarm Protocol And Navigation Kontrol

Keyword: Protocoles

Functional Description: Communication and distance measurement in an uav swarm

URL: https://gitlab.inria.fr/dalu/spank

Author: Stéphane d'Alu

Contact: Stéphane d'Alu

7.2 New platforms

Participants:	Olivier Simonin, Alessandro Renzaglia, Vincent Dufour, Alexandre Bon-
	nefond

• PX4 Vision UAV platform : the team acquired 4 quadrirotor UAVs during year 2021. This platform is funded and used in the projects "Dynaflock" (Inria-DGA) and ANR "CONCERTO".

8 New results

8.1 Bayesian Perception

Participants:Christian Laugier, Lukas Rummelhard (SED), Andres Gonzalez
Moreno, Jerome Lussereau, Thomas Genevois, Alessandro Renzaglia,
Nicolas Turro (SED), Amrita Suresh, Rabbia Asghar.

Recognized as one of the core technologies developed within the team over the years (see related sections in previous activity report of Chroma, and previously e-Motion reports), the CMCDOT framework is a generic Bayesian Perception framework, designed to estimate a dense representation of dynamic environments and the associated risks of collision, by fusing and filtering multi-sensor data. This whole perception system has been developed, implemented and tested on embedded devices, incorporating over time new key modules. In 2021, this framework, and the corresponding software, has continued to be the core of many important industrial partnerships and academic contributions, and to be the subject of important developments, both in terms of research and engineering. Some of those recent evolutions are detailed below.

8.1.1 Extension of the CMCDOT framework to 3D Semantic Occupancy Grids

Participants: Andres Gonzalez Moreno, Lukas Rummelhard, Christian Laugier.

The CMCDOT perception framework has been reworked and extended:

- To better fuse data from different sensors, of different type and with different view points, probabilistic fusion of occupancy grids have been extended in 3 dimensions.
- To enrich perception and prediction capabilities, the whole framework now represents, fuses and filters semantic states instead of sole occupancy.
- To observe such semantic states in 3D grids, methods to generate probabilistic estimates in 3D grids from semantic estimation from neural networks in camera views, have been developed

These framework evolutions led to important software evolutions, including the development of numerous new software bricks, software factorizations and class abstractions, preparing for future upgrades. The first prototype has been developed and is being tested in simulation and with real data, with promising results.

8.1.2 Cooperative Perception with Dynamic Occupancy Grids

Participants: Andres Gonzalez Moreno, Rabbia Asghar, Jerome Lussereau, Nicolas Turro (SED), Lukas Rummelhard(SED), Christian Laugier.




Figure 3: Results from the testing in a simulated environment. The image shows a 2D representation of the 3D the probabilistic semantic state grid generated from the fusion of the grid generated by lidars, and the grid generated by projection of the semantic image, before temporal filtering. The pedestrian occupancy is shown in white, the other occupancy is shown in blue, the free regions in green and the unknown regions in red.

In order to expand coverage and overall perception capabilities of an embedded perception system, data exchange between sensing agents is a valuable solution. If occupancy grids are a well-suited tool to fuse data from heterogeneous sources with different viewpoints, the mere size of these structures makes their efficient communication a real challenge. On an experimental plateform consisting of a infrastructure unit equipped with 2 lidars, a Nvidia TX2 card executing the CMCDOT framework and VTX capabilities, and a connected autonomous Zoe plateform (with its own sensors and CMCDOT framework running), preliminary work on such communication has been conducted. Two main methods of grid transmission from the infrastructure to the autonomous vehicle have been developed and tested:

- a first version which extracts mobile objects from the dynamic occupancy grid of the infrastructure, sends object information to the vehicle using VTX communication, then reconstructs the corresponding occupancy grid based on these (taking into account added uncertainties) and fuses it with local perception.
- a second version which directly compresses the infrastructure occupancy grid, sends it via UDP, and fuses it with the vehicle grid.

Raising many technical challenges, both methods provided promising results, leading to further works next year.

8.1.3 Integration of environment motion prediction in the collision avoidance system

Participants: Thomas Genevois, Christian Laugier.

For several years, CHROMA has been developing navigation and collision avoidance software (DWA Planner), and applied it in various applications (ZOE navigation, ADAS emergency avoidance system, navigation of the MoovIT project). Among its latest developments, GPU optimizations allowed for collision risk estimation module improvements.

The DWA Planner samples possible trajectories over a short time horizon (approximately 2500 trajectories, each projected over a horizon of 6 seconds) and estimates the probable positions of the controlled




Figure 4: From the 2 partly-superimposed occupancy grids generated by the infrastructure and the vehicle (on the left), the vehicle can generate the fused occupancy grid (right), enriching its field of view and confidence in the estimated state of the environment.

vehicle according to a control-command uncertainty model. The occupancy grid is then read at the given positions to estimate the collision risks.

A new module has been developed to extrapolate the occupancy grid from the estimated motion of cell from the CMCDOT. Each moving occupancy particle is projected across multiple cells, representing the occupancy at the next instants. An uncertainty model in acceleration and steering is applied.

By reading the predicted occupancy grids, the DWA can anticipate the movements of other actors to plan trajectories.

8.1.4 Augmented Reality tools for advanced automotive software testing

Participants: Thomas Genevois, Christian Laugier.

CHROMA has also developed an Augmented Reality framework for testing and validation of software on the Renault Zoe experimental vehicle. This framework provides a flexible way to introduce any virtual element in real time in the data of the LiDAR sensors of the vehicle. Our Augmented Reality accurately handles all possible occlusions between real and virtual elements. The representability of test scenes generated by the augmented reality framework has been experimentally proven. It is then possible to easily and safely place the whole vehicle and all its software, from perception to control, in hybrid but realistic test scenes. This new testing methodology is intended to be a bridge between Vehicle-in-the-Loop and real-world testing.

8.1.5 Development of an industrial AIV, light perception and navigation systems

Participants: Thomas Genevois, Amrita Suresh, Christian Laugier.

CHROMA has been working with the company AKEOPLUS, in a new use case, in the scope of the regional R&D project Booster MoovIT, to continue the development of the embedded version of perception and navigation software. This project involves developing a versatile AIV (Autonomous Intelligent Vehicle) dedicated to the logistics of warehouses and industrial workshops. While AKEOPLUS develops

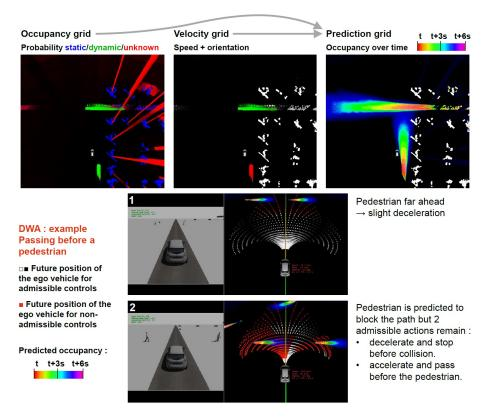


Figure 5: Occupancy grid prediction, and induced behavior of DWA planner

the mechanics, the electronics, the basic automatisms of the robot as well as the supervision system and the user interface, CHROMA develops the functions of perception, path planning and local navigation. The jointly developed AIV should be tested in the workshop of a third-party company, Spanninga. If this specific use case implies new developments, these will also benefit the other applications of the software suite built around the CMCDOT. Such developments included:

- multi-instance CMCDOT for multimodal perception: a new grid-based data fusion method, instancing different CMCDOT for each sensor modality, then fusion the filtered grids, offering promising results
- Bayesian-Occupancy-Grid-based planning without kinematic constraints: a simplified version of the Zoe-adapted Hybrid-State-E* previously-developed method, allowing in these simplified circumstances for quicker computations. Also include added functionalities, like path-smoothing and a partial-replanning service
- Adaptation of the navigation software interface: to allow for management by a supervision system, including multiple online parameters, options, error and status messages, etc.

8.1.6 Validation of AI-based algorithms in autonomous vehicles

Participants: Jean-Baptiste Horel, Alessandro Renzaglia, Anshul Paigwar, Radu Mateescu (Convecs), Christian Laugier.

In the last years, there has been an increasing demand for regulating and validating intelligent vehicle systems to ensure their correct functioning and build public trust in their use. Yet, the analysis of safety and reliability poses a significant challenge. More and more solutions for autonomous driving

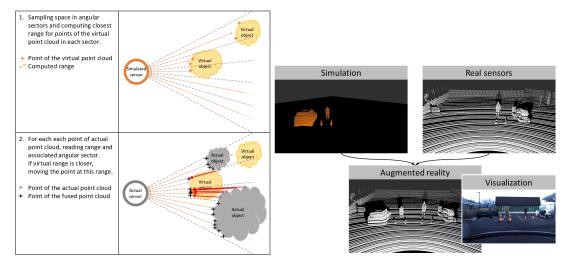


Figure 6: Illustration of the operating principle of pointcloud fusion between real and virtual sensors. Note that this does not affect the resolution of the real sensor and that it respects the relative occlusions between real and virtual objects.

are based on complex AI-based algorithms whose validation is particularly challenging to achieve. An important part of our work has been recently devoted to tackle this problem, finding new suitable approaches to validate probabilistic algorithms for perception and decision making in autonomous driving, and investigating how simulations and experiments in controlled environment can help to solve this challenge. This activity, started with our participation in the European project Enable-S3 (2016-2019), is now continuing with the PRISSMA project, started in April 2021, where we participate in collaboration the the Inria Convecs team. This project, funded by the French government in the framework of the "Grand Défi: Sécuriser, certifier et fiabiliser les systèmes fondés sur l'intelligence artificielle", regroups several companies and public institutes in France and tackles the challenge of the validation and certification of artificial intelligence based solutions for autonomous mobility. A new PhD thesis (J.-B. Horel), co-supervised between Chroma and Convecs teams, started in April 2021 in the framework of PRISSMA.

Within this context, our main work in 2021 has been focused on the automatic generation of large numbers of relevant critical scenarios for autonomous driving simulators [21]. This approach is based on the generation of behavioral conformance tests from a formal model (specifying the ground truth configuration with the range of vehicle behaviors) and a test purpose (specifying the critical feature to focus on). The obtained abstract test cases cover, by construction, all possible executions exercising a given feature, and can be automatically translated into the inputs of autonomous driving simulators. We illustrate our approach by generating thousands of behavior trees for the CARLA simulator for several realistic configurations. An extension of this work, where we model check the traces of the simulation runs, combining the advantages of temporal logic verification and quantitative analyses to validate a probabilistic collision risk estimation, is currently ongoing.

8.2 Situation Awareness & Decision-making for Autonomous Vehicles

Participants: Ozgur Erkent, David Sierra-González, Anshul Paigwar, Christian Laugier, Manuel Alejandro Diaz-Zapata, Andrés Gómez H., Alessandro Renzaglia, Jilles Dibangoye, Luiz Serafim-Guardini, Anne Spalanzani, Wenqian Liu.

In this section, we present all the novel results in the domains of perception, motion prediction and decision-making for autonomous vehicles.




Figure 7: Planning and navigation through several rooms of the MoovIT project simulated environment

8.2.1 Situation Understanding and Motion Forecasting

Participants: Özgür Erkent, David Sierra-González, Wenqian Liu, Christian Laugier.

In the context of our cooperation with Toyota Motor Europe, we study new approaches to understand the environment around an autonomous vehicle. More particularly, we focus on generating semantic grid representations of the environment by fusing information from multiple sensors (e.g. RGB cameras and LIDAR), and on tracking and forecasting the behavior of any detected dynamic obstacles.

Our main output in 2021 is a Multiple Object Detection and Tracking algorithm that works in the above-mentioned semantic grid representation of the environment [20]. In this work, an object detector detects the objects [109] and a Grid Track Network (GTN) takes the information from occupancy [101] and semantic [68] grids, and combines it to track and detect the objects in bird's eye view. The results are evaluated on the Kitti MOT dataset and show comparable results with the state-of-the-art.

In terms of motion forecasting, we have developed in 2021 a novel method to forecast the lane intentions of surrounding vehicles using Graph Neural Networks. This work is currently pending for publication.

Future work will further explore deep learning sensor-fusion techniques for semantic grid generation.

8.2.2 Fusing Event-based and RGB camera for Robust Object Detection in Adverse Conditions

Participants: Abhishek Tomy, Anshul Paigwar, Khushdeep Singh Mann, Alessandro Renzaglia, Christian Laugier.

The ability to detect objects, under image corruptions and under different weather conditions is vital for deep learning models especially when applied to real-world applications such as autonomous driving. Traditional RGB-based detection fails under these conditions and it is thus important to design a sensor suite that is redundant to failures of the primary frame-based detection. Event-based cameras can complement frame-based cameras in low-light conditions and high dynamic range scenarios that an autonomous vehicle can encounter during navigation. Accordingly, we propose a redundant sensor fusion model of event-based and frame-based cameras that is robust to common image corruptions. The method utilizes a voxel grid representation for events as input and proposes a two-parallel feature

extractor network for frames and events. Our sensor fusion approach is more robust to corruptions by over 30% compared to only frame-based detections and outperforms the only event-based detection. The model is trained and evaluated on the publicly released DSEC dataset.

This work has been accepted for presentation at the 2022 IEEE International Conference on Robotics and Automation (ICRA), Philadelphia, USA [29].

8.2.3 Frustum-PointPillars: A Multi-Stage Approach for 3D Object Detection using RGB Camera and LiDAR

Participants: Anshul Paigwar, David Sierra-González, Özgür Erkent, Christian Laugier.

A better understanding of the objects in 3D facilitates better decision-making and path planning. RGB Cameras and LiDAR are the most commonly used sensors in autonomous vehicles for environment perception. Many approaches have shown promising results for 2D detection with RGB Images, but efficiently localizing small objects like pedestrians in the 3D point cloud of large scenes has remained a challenging area of research. We propose a novel method, Frustum-PointPillars, for 3D object detection using LiDAR data. Instead of solely relying on point cloud features, we leverage the mature field of 2D object detection to reduce the search space in the 3D space. Then, we use the Pillar Feature Encoding network for object localization in the reduced point cloud. On the KITTI test set our method outperforms other multi-sensor SOTA approaches for 3D pedestrian localization (Bird's Eye View) and ranked among the top 5 at the time of submission while achieving a significantly faster runtime of 14 Hz.

This work has been published and presented at the 2021 IEEE/CVF International Conference on Computer Vision (ICCVW) Workshop on Autonomous Vehicle Vision [24].

8.2.4 STADIE-Net: Stagewise Disparity Estimation from Stereo Event-based Cameras

Participants: Abhishek Tomy, Anshul Paigwar, Alessandro Renzaglia, Christian Laugier.

Event-based cameras complement the frame-based cameras in low-light conditions and high dynamic range scenarios that a robot can encounter for scene understanding and navigation. Apart from that, the comparatively cheaper cost in relation to a LiDAR sensor makes this a viable candidate when designing a sensor suite for a robot designed to operate in a dynamic environment. One of the challenges that the sensor suite needs to address is the ability to provide a 3D scene understanding of the environment that would enable the robot to localize obstacles in the environment. This work evaluates the accuracy with which an event-based camera can support this task by providing the disparity estimate between the left and right camera frames which can be utilized to calculate the depth of surroundings. A new deep network architecture, named STADIE-Net is proposed that takes advantage of stagewise refinement and prediction of disparity using events from 2 neuromorphic cameras in a stereo setup. The method utilizes voxel grid representation for events as input and proposes a 4 stage network going from coarse to finer disparity prediction. The model is trained and evaluated on the publicly released DSEC dataset that has data recorded from multiple cities using event-based and frame-based cameras mounted on a moving vehicle. Experimental results show comparable accuracy with the baseline method provided for the DSEC dataset.

This work was presented at Conference on Computer Vision and Pattern Recognition, Workshop on Event-based Vision (CVPRW), 2021, Nashville, United States [45].

8.2.5 Predicting Future Occupancy Grids in Dynamic Environment with Spatio-Temporal Learning

Participants: Khushdeep SinghMann , Abhishek Tomy, Anshul Paigwar, Alessandro Renzaglia, Christian Laugier.

Reliably predicting future occupancy of highly dynamic urban environments is an important precursor for safe autonomous navigation. Common challenges in the prediction include forecasting the relative position of other vehicles, modeling the dynamics of vehicles subjected to different traffic conditions, and vanishing surrounding objects. To tackle these challenges, we propose a Spatio-temporal prediction network pipeline that takes the past information from the environment and semantic labels separately for generating future occupancy predictions. Compared to the current SOTA, our approach predicts occupancy for a longer horizon of 3 seconds and in a relatively complex environment from the nuScenes dataset. Our experimental results demonstrate the ability of Spatio-temporal networks to understand scene dynamics without the need for HD-Maps and explicit modeling of dynamic objects. We publicly release our occupancy grid dataset based on nuScenes to support further research.

This work has been submitted for review at the 2022 IEEE Intelligent Vehicle Symposium (IV).

8.2.6 Panoptic Grid generation from monocular camera images

Participants: Manuel Alejandro Diaz-Zapata, Özgür Erkent, David Sierra-Gonzalez, Nicolas Turro, Lukas Rummelhard, Jilles Dibangoye, Christian Laugier.

During the year 2021, given our work on segmentation of camera images [19] we continued the work towards the panoptic segmentation of occupancy grids given camera images. As a first approach, we used information from a stereo pair to perform panoptic segmentation given the corresponding orthogonal projection of the RGB image based on the estimated depth. With the RGB information in the grid space, a modified SOLOv2 [116] network was used to perform both instance and semantic segmentation on the projected images. This network was first trained on a mix of the projection of the ground truth labels available in the Cityscapes Dataset [61] and a small subset of densely annotated samples from it.

As future work, we plan to use other datasets such as the NuScenes dataset [59] and move to a sensor fusion approach where LiDAR and camera images can be used together to exploit their corresponding features for a better generation of semantic grids.

8.2.7 Real-time Collision Risk Estimation based on Stochastic Reachability Spaces

Participants: Unmesh Patil, Anshul Paigwar, Alessandro Renzaglia, Christian Laugier.

To guarantee the safety of autonomous vehicles and the robustness of driver assistance systems, it is essential to have a reliable evaluation of the risk of collision with the traffic participants. To estimate the risk, the system needs to perceive the environment, track the objects and predict their future actions. However, all the uncertainties involved in both sensing and prediction make this problem particularly challenging. In this work [25], we studied new probabilistic models to obtain stochastic reachability spaces for vehicles and pedestrians detected in the scene. We then exploit these probabilistic predictions of the road-users' future positions, along with the expected ego-vehicle trajectory, to estimate the probability of collision risk in real-time. The proposed stochastic models only depend on the velocity, acceleration, tracked bounding box, and the class of the detected object. This information can easily be obtained through off-the-shelf 3D object detection frameworks. As a result, the proposed approach for collision risk estimation is widely applicable to a variety of autonomous vehicle platforms. To validate our approach, we tested the stochastic motion prediction on the KITTI dataset. Further experiments were also carried out in the CARLA simulator, by reproducing realistic collision scenarios, with the goal of demonstrating the effectiveness of our risk prediction.

8.3 Robust state estimation (Sensor fusion)

Participants: Agostino Martinelli.

This research is the follow up of Agostino Martinelli's investigations carried out during the last seven years, which mainly consisted in the derivation of the analytical solution of the unknown input observability problem. This is the problem of obtaining a simple analytical criterion to check the observability of the state that characterizes a nonlinear system when its dynamics are driven by inputs which are unknown and act as disturbances. This was an open problem, formulated during the 1960's by the automatic control community and that remained unsolved for half century.

In December 2018, Martinelli was invited by the Society for Industrial and Applied Mathematics (SIAM) to write a book with the solution of this problem. This was the main work during 2019 [86]. The book contains a general analytical solution of this open problem. The solution is an algorithm that automatically provides the observability of a given system (technically speaking it provides the observability codistribution), independently of its complexity and nonlinearity, and in the presence of unknown inputs. On the other hand, this solution is based on an important assumption that, in the book, was called *canonicity with respect to the unknown inputs*. In addition, even in the case of systems that satisfy this assumption, the convergence criterion of the algorithm provided in [86] can fail in some special cases.

The research carried out during 2021 has been focused on the following three main topics:

- 1. Obtaining a general convergence criterion of the algorithm in the canonical case.
- 2. Dealing with systems that do not satisfy the canonicity assumption.
- 3. Investigating the problem of unknown input reconstruction, which is strongly related to the problem of state observability in the presence of unknown inputs.

All these objectives have been successfully accomplished and, at the moment, published on arXiv [85]. The same results have been accepted for publication, in the format of a very long paper, by the Journal of Information Fusion and, part of these results, are also conditionally accepted for publication on the Transaction on Automatic Control.

We exhaustively dealt with the systems that do not belong to the category of the systems that are canonical with respect to their unknown inputs. We provided new definitions of this concept and we obtained a more general solution that can also be applied to systems that are not canonical with respect to their unknown inputs. In addition, we showed that, in some cases, we can transform a non canonical system into a canonical system. We called these systems *canonizable*. The new proposed solution can deal with the case where the system is not canonical and not even canonizable. This new solution is also provided in the form of a new algorithm. Finally, as a simple consequence of these results, we also provided the answer to the problem of unknown input reconstruction which is intimately related to the problem of state observability.

8.4 Motion-planning in dense pedestrian environments

Under the coordination of Anne Splanazani, we study new motion planning algorithms to allow robots/ vehicles to navigate in human populated environment while predicting pedestrians' motions. We model pedestrians and crowd behaviors using notions of social forces and cooperative behavior estimations. We investigate new methods to build safe and socially compliant trajectories using theses models of behaviors. We propose proactive navigation solutions as well as deep learning ones. The works of year 2021 are presented below.

8.4.1 Modelling crowds and autonomous vehicles using Extended Social Force Models



Figure 8: Illustration of a typical scene of an AV sharing its space with pedestrians

Participants: Manon Predhumeau (LIG Grenoble & Chroma), Anne Spalanzani, Julie Dugdale (LIG Grenoble).

The focus of this work has been on the realistic simulation of crowds in shared spaces with an autonomous vehicle (AV), see Fig. 8. We proposed an agent-based model for pedestrian reactions to an AV in a shared space, based on empirical studies and the state of the art. The model includes an AV with Renault Zoé car's characteristics, and pedestrians' reactions to the vehicle. The model extends the Social Force Model with a new decision model, which integrates various observed reactions of pedestrians and pedestrians groups. We performed a qualitative and quantitative evaluation of the proposed model, through comparisons of the simulated trajectories with ground truth trajectories. The proposed model reproduces well the various pedestrians behaviors: running to cross, stopping to wait without deviating, staying in social group to avoid the AV. The model can be used for predicting pedestrians' displacement, linear velocity, orientation, and approach distance around the AV in fundamental interactions (AAMAS'21 [27]).

We implemented this model using Pedsim_ros and proposed an open source simulation tool to help the robotic community with AV developments. The simulator integrates various observed pedestrians behaviours, with individual pedestrians as well as pedestrian groups with four different types of relation-ships (SCS'20 [96]). Complex shared spaces situations have been modeled, which require the interaction of a large number of pedestrians responding to the AV movement. The simulated AV can be controlled by an external ROS module, so that AV navigation algorithms can be tested in various realistic, crowded shared space environments, before real-world experiments. Moreover, simulations can reproduce real world scenes and can run faster than real-time to help live prediction of pedestrian trajectories around the AV.

8.4.2 Proactive Navigation for navigating dense human populated environments

Participants: Maria Kabtoul, , Anne Spalanzani, , Philippe Martinet *(Chorale, Inria Sophia Antipolis)*.

Developing autonomous vehicles capable of navigating safely and socially around pedestrians is a major challenge in intelligent transportation. This challenge cannot be met without understanding pedestrians' behavioral response to an autonomous vehicle, and the task of building a clear and quantitative description of the pedestrian to vehicle interaction remains a key milestone in autonomous navigation research. As a step towards safe proactive navigation in a space shared with pedestrians, we started to introduce in 2018 a pedestrian-vehicle interaction behavioral model. The model estimates the pedestrian's cooperation with the vehicle in an interaction scenario by a quantitative time-varying function. Using

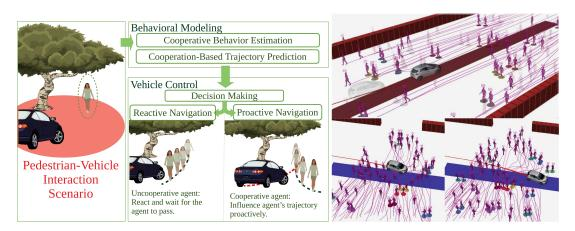


Figure 9: a. Illustration of the Principle of Proactive Navigation. b. Proactive navigation through crowds.

this cooperation estimation the pedestrian's trajectory is predicted by a cooperation-based trajectory planning model (see Fig. 9.a). Both parts of the model are tested and validated using real-life recorded scenarios of pedestrian-vehicle interaction. The model is capable of describing and predicting agents' behaviors when interacting with a vehicle in both lateral and frontal crossing scenarios. In early 2019, we used this cooperation based behavioral model to design a proactive longitudinal velocity controller. The suggested velocity control strategy enabled the vehicle to cooperate and proactively interact with its surrounding rather than merely reacting to the behavior of the pedestrians. This resulted in more natural driving patterns, avoiding the sub-optimal navigation solutions which result in over-reactive methods. The method is tested and validated in lateral interactions with a flow of pedestrians. The method showed a high gain in the time to reach the goal in comparison with reactive navigation, while ensuring the pedestrians safety. In 2020, we integrated the previous navigation system with the PedSim simulator under ROS. Next, we worked on a proactive and human-like maneuvering system to deploy the steering control part of the navigation system. We adopted a two-step approach. In the first step, the navigation space is explored proactively and an optimal navigation channel is found using a fuzzy logic model. This proactive dynamic channel is guaranteed to exist even in dense scenarios where obstacle free paths do not exist. In the second step, a human-like steering is adapted using a Quintic transition path and a sliding mode control approach. The resulting system is tested under ROS in combination with the longitudinal velocity controller and the cooperation-based behavioral model. The resulting system is validated in both frontal and lateral interactions with dense crowds (see Fig. 9.b). The system results in major advantage in the travel time avoiding the freezing of the vehicle, while ensuring the pedestrian's safety. This work has been published in ITSC'20 [73], ICRA'20 [74] and ICRA'22 [22]

8.5 Online planning and learning for robot navigation

8.5.1 Deep-Learning for task-based motion planning

Participants: Edward Beeching, Pierre Marza (PhD. student LIRIS), Christian Wolf (LIRIS/INSA Lyon), Jilles Dibangoye, Olivier Simonin, Laetitia Matignon (LIRIS/Lyon 1).

Our goal is the automatic learning of robot navigation in complex environments based on specific tasks and from visual input. The robot automatically navigates in the environment in order to solve a specific problem, which can be posed explicitly and be encoded in the algorithm (e.g. find all occurences of a given object in the environment, or recognize the current activities of all the actors in this environment) or which can be given in an encoded form as additional input, like text. Addressing these problems requires competences in computer vision, machine learning and AI, and robotics (navigation and paths planning).




Figure 10: a) Analysis of the EgoMap for key steps (different rows) during an episode. Left column - RGB observations, central column - the three largest PCA components of features mapped in the spatially structured memory, right - attention heat map (result of the query) and x,y query position vector b) illustration of the Godot RL Agents interface.

A critical part for solving these kind of problems involving autonomous agents is handling memory and planning. Many control problems in partially observed 3D environments involve long term dependencies and planning. Solving these problems requires agents to learn several key capacities: *spatial reasoning* (exploring the environment and learning spatio-temporal regularities) and *semantic mapping* (discovering semantics from interactions). While solutions exist for semantic mapping and semantic SLAM [60, 110], a more interesting problem arises when the semantics of objects and their affordances are not supervised, but defined through the task and thus learned from reward.

PhD thesis of Edward Beeching (since 2018, Inria grant): After showing that through visualizations an agent can learn to map relevant objects in its spatial memory without any supervision purely from reward (see Fig. 10.a and [53, 52, 51]) we proposed a 3D training framework. E. Beeching developed the Godot RL Agents, which is an interface between DeepRL algorithms and the Godot Game Engine (Linietsky 2014). This new framework allows to create 2D & 3D games to learn behaviors with automated testing and multi-process parallel training (see Fig. 10.b). In the fall of 2021, E. Beeching wrote his doctoral thesis, which he will defend on May 3, 2022.

PhD thesis of Pierre Marza (since Dec. 2020). In the context of the REMEMBER AI Chair, P. Marza started a PhD on the subject "Large-scale learning of high-level navigation skills for autonomous agents in 3D environments" (supervised by C. Wolf, L. Matignon and O. Simonin). We propose to extend the advances to the sequential decision-making of agents in a context of planning and control in complex 3D environments. A key question is the ability to learn representations with minimal human intervention and annotation. From the Egocentric Map approach, we introduced supplementary supervision in the form of auxiliary tasks designed to favor the emergence of spatial perception capabilities in agents trained for a goal-reaching downstream objective. This allowed us to win the MultiON Challenge at CVPR2021 Embodied AI Workshop. A paper presenting our architecture with the auxiliary tasks is under review.

8.5.2 Navigation Among Movable Obstacles: extension to multi-robot and social constraints

Participants: Benoit Renault, Olivier Simonin, Jacques Saraydaryan, Fabrice Jumel.

In 2018 we started to study the NAMO planning problem (Navigation Among Movable Obstacles). Since 2019, the PhD thesis of Benoit Renault aims to extend NAMO in two directions:

• Defining Social-NAMO, by considering where obstacles should be optimally moved with regards to space access. We have defined new spatial cost functions and extended existing NAMO algorithms

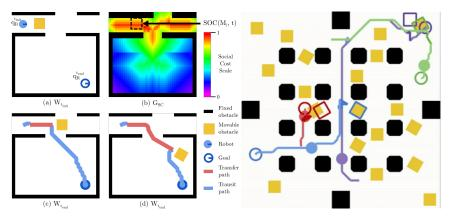


Figure 11: Illustration of a) S-NAMO planning b) MR-NAMO planning.

with the ability to maintain area accesses (connectivity) for humans and robots, see IROS publication [97]. We also developed a simulator for NAMO, and its extensions, called S-NAMO-SIM (see Fig. 11.a).

• Defining Multi-robot NAMO (MR-NAMO). It consists in generalizing the problem to *n* robots that can move the objects of the environment in order to reach their individual goal positions. We have proposed a first coordination strategy based on local rules. We have shown that considering the social cost we introduced with S-NAMO offers a significant gain for solving MR-NAMO because of the rearranging it provides (see Fig. 11.b).

In 2021, a particular effort has been made to create varied and complex multi-robot NAMO scenarios. This allowed to extend the evaluation of the proposed approaches. In addition, we identifed the different deadlocks that can occurs between robots. We then proposed some local rules (heuristics) allowing to solve certain deadlocks, by exploiting the social cost map computed in S-NAMO (a conference paper is in preparation). Since the end of 2021, B. Renault is writting his doctoral thesis .

8.6 Swarm of UAVs: control, optimization and communication

8.6.1 Multi-UAV Exploration and Visual Coverage of 3D Environments

Participants: Alessandro Renzaglia, Olivier Simonin, Jilles Dibangoye, Vincent Dufour.

Multi-robot teams, especially when involving aerial vehicles (UAVs ²⁰), are extremely efficient systems to help humans in acquiring information on large and complex environments. In these scenarios, cooperative coverage and exploration are two fundamental problems with numerous important applications, such as mapping, inspection of complex structures, and search and rescue missions. In both cases, the robots' goal is to navigate through the environment and cooperate to maximize the observed area, either by finding optimal static configurations that provides the best global view in the case of the coverage or by maximizing the new observed areas at every step until the environment becomes completely known in the case of the exploration.

Following our recent results on these problems [100], [99], in the last year we focused on a strictly related path planning problem where a fleet of UAVs must use both prior information and online gathered data to efficiently inspect large surfaces such as ship hulls and water tanks (work submitted to IROS22, currently under review.). This work is conducted in the framework of the H2020 European project BugWright2, where one central use-case is focused on corrosion detection and inspection on cargo ships. In our case, UAVs can detect corrosion patches and other defects on the surface from low-resolution

²⁰Unmanned Aerial Vehicles

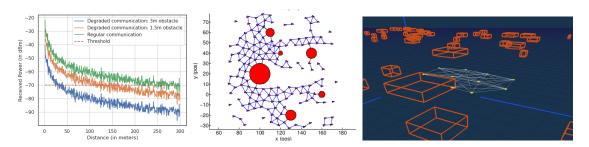


Figure 12: (a) Evolution of the received power as a function of inter-agent distance with/out obstacles (b) Simulation of the Olfati-Saber model (c) Our UAVs flocking simulator (extended from Viragh et al.)

images. If defects are detected, they get closer to the surface for a high-resolution inspection. The prior information provides expected defects locations and is affected by both false positives and false negatives. The mission objective is to prioritize the close-up inspection of defected areas while keeping a reasonable time for the coverage of the entire surface. In this work, we propose two solutions to this problem: a coverage algorithm that divides the problem into a set of Traveling Salesman Problems (Part-TSP) and a cooperative frontier approach that introduces frontier utilities to incorporate the prior information (Coop-Frontier). We extensively tested our solutions in simulation and compare them with alternative solutions. Additional work on this subject, which involves a Master internship currently ongoing, aims at leveraging the probabilistic prior information to optimally partition the environment and equally distribute the expected inspection time among the robots.

8.6.2 Controlled mobility & communication optimization in swarm of UAVs

Participants: Remy Grunblatt (*PhD. student LIP & CITI*), Isabelle Guerin-Lassous (*In-ria/Lyon 1 Dante team*), Olivier Simonin.

At the same time Remy Grunblatt defended his PhD on beginning of 2021 [38, 13], we started the CONCERTO ANR ("mobilité Contrôlée et cOmmunicatioNs effiCaces dans une flottE de dRones auTo-Organisée"). The first year was dedicated to build a state of the art on controlled mobility of swarm of drones, to discover partner experimental platforms, to select a common UAV platform (the PX4 Vision) and to define a common scenario/model to study and experiment. We chosen to study a leader-follower flocking model (based on the Olfati-Saber model) that we aim at measuring and controling the communication flows in outdoor deployment. As a first stage, we prepared indoor experiments in Nantes LS2N platform.

8.6.3 Decentralized control of swarm of UAVs: Flocking models

Participants: Alexandre Bonnefond *(Phd. Inria/CITI)*, , Isabelle Guerrin-Lassous *(LIP/Inria/Dante Lyon 1)*, , Olivier Simonin, , Vincent Dufour.

This work is conduced through the Inria/DGA "AI" project "DYNAFLOCK" (2019-22). It funds the **PhD thesis of Alexandre Bonnefond.**

In this work, we study existing flocking models (decentralized swarm navigation) and propose extensions to improve their abilities to deal with environments having obstacles impacting the communication quality. Often depicted as robust systems, there is yet a lack of understanding how flocking models compare and how they are impacted by the communication quality when they exchange control data. In 2020, we first modeled the obstacles' impact on communications in a simulator that we use to optimize flocking parameters (see. Fig. 12 a,b). Second, we extended and combined two standard models, Olfati-Saber [90] and Vásárhelyi et al. [112] (see Fig. 12 b,c), to improve their ability to stay connected while evolving in environments with different obstacles distributions. This work has been published in IROS 2021 [17] and JFSMA 2021 [31] conferences.

In 2021, the work continued in two directions : 1) by simulating more accuratly these models in the Gazebo 3D simulator, in order to prepare real experiments with the PX4 Vision platfom, 2) by modeling the agent's pressure inside the flock. From this new individual measure we derived an asymetric repulsion law, which allows to reduce agent collisions and the fragmentation of the flock. A publication is in preparation.

8.7 Multi-Agent Sequential Decision-Making under Uncertainty

This research is the follow up of a subgroup led by Jilles S. Dibangoye carried out during the last five years, which include foundations of sequential decision making by a group of cooperative or competitive robots or more generally artificial agents. To this end, we explore combinatorial, convex optimization and reinforcement learning methods.

8.7.1 Optimally solving zero-sum games using centralized planning for decentralized control theory

Participants:	Aurelien Delage (PhD Student), Jilles S. Dibangoye, , Olivier Buffet (In-
	ria Nancy, Larsen), Vincent Thomas (Inria Nancy, Larsen), Abdallah Saf-
	fidine (Univ. New South Whales), Christopher Amato (Univ. New
	Hampshire), François Charpillet (Inria Nancy, Larsen).

During the last two years, we investigated deep and standard reinforcement learning for solving systems with multiple agents and different information structures. Our preliminary results include:

- 1. (Theoretical) As an extension of [63] in the competitive cases, we characterize the optimal solution of two-player fully and partially observable stochastic games.
- (Theoretical) We further exhibit new underlying structures of the optimal solution for both noncooperative two-player settings with information asymmetry, one agent sees what the other does and sees.
- 3. (Algorithmic) We extend a non-trivial procedure for computing such optimal solutions.

This work aims at reinforcing a recent theory and algorithms to optimally solving a two-person zero-sum POSGs (zs-POSGs). That is, a general framework for modeling and solving two-person zero-sum games (zs-Games) with imperfect information. Our theory builds upon a proof that the original problem is reducible to a zs-Game—but now with perfect information. In this form, we show that the dynamic programming theory applies. In particular, we extended Bellman equations [54] for zs-POSGs, and coined them maximin (resp. minimax) equations. Even more importantly, we demonstrated Von Neumann & Morgenstern's minimax theorem [115] [114] holds in zs-POSGs. We further proved that value functions—solutions of maximin (resp. minimax) equations—yield special structures. More specifically, the optimal value functions are Lipchitz-continuous. Together these findings allow us to extend planning techniques from simpler settings to zs-POSGs. To cope with high-dimensional settings, we also investigated low-dimensional (possibly non-convex) representations of the approximations of the optimal value functions. This research direction lead to many publications in different avenues [58] along with technical reports [12].

PhD thesis of Aurelien Delage (since Sept. 2020, ANR JCJC PLASMA). This thesis aims at extending ideas conducted on cooperative multi-agent partially observable systems to pure competitive ones.

8.7.2 HSVI fo zs-POSGs using Concavity, Convexity and Lipschitz Properties

Participants: Delage Aurelien (*PhD Student*), Jilles S. Dibangoye, , Olivier Buffet (*In-ria Nancy, Larsen*).

Dynamic programming and heuristic search are at the core of state-of-the-art solvers for sequential decision-making problems. In partially observable or collaborative settings (e.g., POMDPs and Dec-POMDPs), this requires introducing an appropriate statistic that induces a fully observable problem as well as bounding (convex) approximators of the optimal value function. This approach has succeeded in some subclasses of 2-player zero-sum partially observable stochastic games (zs-POSGs) as well, but failed in the general case despite known concavity and convexity properties, which only led to heuristic algorithms with poor convergence guarantees. We overcome this issue, leveraging on these properties to derive bounding approximators and efficient update and selection operators, before deriving a prototypical solver inspired by HSVI that provably converges to an ϵ -optimal solution in finite time, and which we empirically evaluate. This opens the door to a novel family of promising approaches complementing those relying on linear programming or iterative methods [43].

8.7.3 Optimally Solving Decentralized POMDPs Under Hierarchical Information Sharing

Participants: Sayil Barish (*MS Intern*), Albert David, Xie Yuxuan (*BS Intern*), Olivier Buffet (*Inria Nancy, Larsen*), Jilles S. Dibangoye.

This work is the result of an effort to provide a strong theory for optimally solving decentralized decision-making problems, represented as decentralized partially observable Markov decision processes (Dec-POMDPs), with tractable structures [117]. This work describes core ideas of multi-agent reinforcement learning algorithms for decentralized partially observable Markov decision processes (Dec-POMDPs) under hierarchical information sharing. That is the dominant management style in our society—each agent knows what her immediate subordinate knows. In this case, we prove backups to be linear due to (normal-form) Bellman optimality equations being for the first time specified in extensive form. Doing so, one can sequence agent decisions at every point in time while still preserving optimality; hence paving the way for the first optimal *Q*-learning algorithm with linear-time updates for an important subclass of Dec-POMDPs. That is a significant improvement over the double-exponential time required for normal-form Bellman optimality equations, in which updates of agent decisions are performed in sync every point in time. Experiments show algorithms utilizing extensive instead of normal-form Bellman optimality equations can be applied effectively to much larger problems.

8.7.4 Stable Reinforcement Learning Methods

Participants: Jilles S. Dibangoye, , Nicolas Marchand (GIPSA lab, Grenoble), Ahmad Hably (GIPSA lab, Grenoble), Estéban Carvalho (PhD Student, GIPSA lab, Citi lab), Vincent Andrieu (LAGEPP, Lyon), Daniele Astolfi (LAGEPP, Lyon), Giacomo Casadeic (LAGEPP, Lyon), Madiha Nadri (LAGEPP, Lyon), Samuele Zoboli (PhD Student, LAGEPP, Citi lab).

This recent research project is at the intersection of three closely related research fields: optimal control, machine learning, and mobile robotics. In this project, we try to find the best compromise between control methodologies to provide stability guarantees and machine learning methodologies that can scale up and converge towards a locally optimal solution. Applications of this hybrid methodology concern mobile robotics, including the driving of drones at very high speed. Two PhD. theses have been started on this problem the last year.

PhD thesis of Estéban Carvalho (since Oct. 2019). The first thesis focuses on high-speed navigation for UAVs in collaboration with the laboratory GIPSA. The goal of this PhD is to develop safe and aggressive piloting algorithms for UAVs. Piloting algorithms will be designed on event-switched control coupled

with AI routines to cope with unmodeled and uncertain part of the system to reach as much as possible the limits of aggressive flight.

PhD thesis of Samuele Zoboli (since Jul. 2020, ANR DELICIO). In control theory, a natural approach for the design of stabilizing control is to consider a linear approximation around the operating point of the dynamic system. In this way, it is possible to design control laws that are optimal and which guaranteed stability for the linearized system. However, this behavior is only guaranteed for the original system around this operating point (local approach). The aim of this PhD thesis is to develop new real time algorithms (contol law and estimation algorithms for dynamical systems) that combines tools coming from control theory and reinforcement learning.

8.7.5 Neural Enhanced Control for Quadrotor Linear Behavior Fitting

Participants:	Estéban Carvalho (PhD Student, GIPSA lab, Citi lab), Pierre Sus-
	bielle (GIPSA lab, Grenoble), Ahmad Hably (GIPSA lab, Grenoble), Jilles
	S. Dibangoye, , Nicolas Marchand (GIPSA lab, Grenoble).

Designing an efficient autopilot for a quadrotor can be a very long and tedious process. This comes from the complex nonlinear dynamics that rule the flying robot behavior as battery discharge, blade flapping, gyroscopic effect, frictions, etc. In this paper we proposed to use a traditional cascaded control architecture enhanced with Deep Neural Network (DNN). The idea is to easily setup a control algorithm using linear cascaded laws and then correct unmodelled dynamics and approximations made during the linear control design with the DNN. The tuning process is reduced to choice of proportional and derivative gains of each control loop. The approach is tested in the ROS/Gazebo simulation environment and experimentally in a motion capture room. Results confirm that the methodology significantly improves the performance of linear approaches on nonlinear quadrotor system.

8.7.6 Neural Network Assisted Feedback Linearization Control for Quadrotor Flight with Unknown Suspended Load

Participants:Estéban Carvalho (PhD Student, GIPSA lab, Citi lab), Pierre Sus-
bielle (GIPSA lab, Grenoble), Ahmad Hably (GIPSA lab, Grenoble), Nico-
las Marchand (GIPSA lab, Grenoble), Jilles S. Dibangoye.

Load transportation problem for quadrotor is a very emerging application. The presence of a suspended load is known to generate problematic disturbances. Knowledge of the latter is often used for the design of the controller and is often based on simplifying assumptions. In order to follow a given trajectory while minimizing the perturbations of an unknown load we propose a Deep Neural Network (DNN) Assisted Feedback Linearization Controller. The DNN is used to learn load dynamics using flight data. Online estimation of these perturbation dynamics is then used to perform exact feedback linearization. The proposed approach is tested experimentally and demonstrates the effectiveness of this hybrid control architecture.

8.7.7 Locally Asymptotically Stable Deep Actor-Critic Algorithms For Quadratic Cost Setpoint Optimal Control Problems

Participants: Samuele Zoboli *(PhD Student, LAGEPP, Citi lab)*, Vincent Andrieu *(LAGEPP, Lyon)*, Daniele Astolfi *(LAGEPP, Lyon)*, Giacomo Casadeic *(LAGEPP, Lyon)*, Madiha Nadri *(LAGEPP, Lyon)*, Jilles S. Dibangoye.

Deep reinforcement learning (DRL) algorithms showed surprising capabilities in solving complex nonlinear control problems. However, these capabilities come at a price. For instance, they construct

controllers with only practical stability properties. On the contrary, Lyapunov-based controllers provide strong stability guarantees by exploiting the knowledge about the dynamic model. A recent work proved DRL algorithms, enhanced with such dynamic model information, locally guarantee desirable properties. The present work circumvents the requirement of local dynamic model's knowledge by learning it from data. The resulting DRL algorithms achieve the best of both worlds: local strong stability properties and improved domain of attraction compared to classical Lyapunov-based methods. Experiments over three benchmarks support our claims.

8.7.8 Reinforcement Learning Policies With Local LQR Guarantees For Nonlinear Discrete-Time Systems

Participants:Samuele Zoboli (PhD Student, LAGEPP, Citi lab), Vincent Andrieu (LAGEPP, Lyon), Daniele Astolfi (LAGEPP, Lyon), Giacomo Casadeic (LAGEPP, Lyon), Madiha Nadri (LAGEPP, Lyon), Jilles S. Dibangoye.

Optimal control of nonlinear systems is a difficult problem which has been addressed by both the Control Theory (CT) and Reinforcement Learning (RL) communities. Frequently, the former relies on the linearization of the system thus obtaining only local guarantees. The latter relies on data to build model-free controllers, focused solely on performances. In this paper we proposed a methodology to combine the advantages of both approaches, casting the formulation of an optimal local Linear Quadratic Regulator (LQR) into a Deep RL problem. Our solution builds on the linear framework to derive a learnt nonlinear controller showing local stability properties and global performances.

8.8 Constraint Optimisation problem

8.8.1 Constraint Programming

Participants:Jean-Yves Courtonne (Inria STEEP), François Delobel (LIMOS),
Léon Fauste, Pascal Lafourcade (LIMOS), Luc Libralesso, Mathieu Man-
geot (Inria STEEP), Loïc Rouquette, Christine Solnon.

In many of our applications, we have to solve constrained optimization problems (COPs) such as vehicle routing problems, or multi-agent path finding problems, for example. These COPs are usually NP-hard, and we study and design algorithms for solving these problems. We more particularly study approaches based on Constraint Programming (CP), that provides declarative languages for describing these problems by means of constraints, and generic algorithms for solving them by means of constraint propagation. In [23], we show how to automatically generate efficient CP models for solving differential cryptanalysis problems given the description of a symmetric block cipher.

PhD thesis of Loïc Rouquette (since Oct. 2019). This thesis is funded by the ANR project DeCrypt, that aims at designing declarative languages (based on CP) for solving cryptanalysis problems. During the first year of his thesis, Loïc has designed new propagation algorithms that are integrated in the Choco CP library. During the second year, he has designed CP models for mounting related-key differential attacks of Rijndael (paper submitted to AfricaCrypt) and Boomerang attacks of WARP (paper submitted to FSE).

PhD thesis of Léon Fauste (since Sept. 2021). This thesis is funded by *Ecole Normale Supérieure Paris Saclay* and it is co-supervised by Mathieu Mangeot, Jean-Yves Courtonne (from Inria STEEP team) and Christine Solnon. The goal of the thesis is to design new tools for choosing the best geographical scale when relocating productive activities, and the context of this work is described in [32]. During the first months of his thesis, Léon has designed a first Integer Linear Programming (ILP) model described in [35].

8.8.2 Multi-Robot Path Planning with cable constraints

Participants: Xiao Peng (PhD. student CITI), Christine Solnon, Olivier Simonin.

The research is done within the context of the **european project BugWright2** that aims at designing an adaptable autonomous multi-robot solution for servicing ship outer hulls.

PhD thesis of Xiao Peng (since Nov. 2020). The goal of this PhD thesis is to design algorithms for planning a set of mobile robots, each attached to a flexible cable, to cover an area with obstacles. In [26], we formally define the Non-Crossing MAPF (NC-MAPF) problem and show how to compute lower and upper bounds for this problem by solving well known assignment problems, we introduce a Variable Neighbourhood Search approach for improving the upper bound, and we introduce a CP model for solving the problem to optimality. In [94], we extend this approach to the case of non point-sized robots.

8.8.3 Vehicle routing problems

Participants: Romain Fontaine (*PhD Student CITI*), Thierry Garaix (*LIMOS, Saint Etienne*), Omar Rifki (*LIMOS, Saint Etienne*), Jilles S. Dibangoye, Christine Solnon.

The research is done within the context of the transportation challenge and funded by INSA Lyon.

Integration of traffic conditions: In classical vehicle routing problems, travel times between locations to visit are assumed to be constant. This is not realistic because traffic conditions are not constant throughout the day, especially in an urban context. As a consequence, quickest paths (i.e., successions of road links), and travel times between locations may change along the day. To fill this lack of realism, cost functions that define travel times must become time-dependent. These time-dependent cost functions are defined by exploiting data coming from sensors, and the frequency of the measures as well as the number and the position of the sensors may have an impact on tour quality.

PhD thesis of Romain Fontaine (since Oct. 2020). State-of-the-art approaches for solving vehicle routing problems hardly scale when considering time-dependent cost functions. The goal of the PhD thesis of Romain is to design new algorithms based on dynamic programming. Constraints (such as, for example, time-windows or pickup-and-delivery constraints) are exploited to prune states, and new bounds and heuristics are designed to guide the search. The approach is described in [70].

Theoretical and empirical study of routing problems. We study the impact of time-window constraints on the satisfiability and the difficulty of routing problems in [28].

9 Bilateral contracts and grants with industry

9.1 Bilateral contracts with industry

9.1.1 Toyota Motor Europe (2006 - 2022)

Participants: Christian Laugier, David Sierra González, Özgür Erkent, Jilles Dibangoye, Christian Wolf.

The contract with Toyota Motors Europe is a joint collaboration involving Toyota Motors Europe, Inria and ProbaYes. It follows a first successful short term collaboration with Toyota in 2005. This contract aims at developing innovative technologies in the context of automotive safety. The idea is to improve road safety in driving situations by equipping vehicles with the technology to model on the fly the dynamic environment, to sense and identify potentially dangerous traffic participants or road obstacles, and

to evaluate the collision risk. The sensing is performed using sensors commonly used in automotive applications such as cameras and lidar.

This collaboration has been extended in 2018 for 4 years (period 2018-2021) and Toyota provides us with an experimental vehicle Lexus equipped with various sensing and control capabilities. Several additional connected technical contracts have also been signed, and an exploitation license for the *CMCDOT* software has been bought by Toyota in 2018.

9.1.2 Sumitomo Electric Industries (2020-22)

Participants:Christian Laugier, Lukas Rummelhard (SED), Andres Gonzalez
Moreno, Rabbia Asghar, Jerome Lussereau, Nicolas Turro (SED).

R&D project (275K€) to develop and demonstrate multi-modal perception using communicating infrastructures, data exchange and fusion between such infrastructure and mobile autonomous vehicles, and the added value of such architecture. Based on embedded Bayesian perception systems (CMCDOT framework), the project aims to develop long-term prediction and risk assessment.

9.2 Bilateral grants with industry

9.2.1 Renault (2019 - 2022)

Participants:Luiz Alberto Guardini Serafim, , Christian Laugier, Anne Spalanzani,
Philippe Martinet(Inria Sophia, Chorale team) .

This contract was linked to the PhD Thesis of Luiz Alberto Guardini Serafim (Cifre Thesis). The objective is to address the open problem of emergency obstacle avoidance in complex traffic situations (for ADAS or AD applications) using planning in grid occupancy.

9.2.2 IRT Nanoelec – Security of Autonomous Vehicles project (2018 - 2020), Security of Industrial Robotics (2021-2023)

 Participants:
 Christian Laugier, , Lukas Rummelhard (SED), , Jerome Lussereau, ,

 Andres Gonzalez Moreno
 , Thomas Genevois, Nicolas Turro (SED).

Security of Autonomous Vehicles, then Security of Industrial Robotics, is a project supported by PIA in the scope of the program PULSE of IRT Nanoelec. The objective of this project is to integrate, develop and promote technological bricks of context capture, for the safety of the autonomous vehicle. Building on *Embedded Bayesian Perception for Dynamic Environment*, Bayesian data fusion and filtering technologies from sets of heterogeneous sensors, these bricks make it possible to secure the movements of vehicles, but also provide them with an enriched and useful representation for autonomy functions themselves. In this context, various demonstrators embedding those technology bricks are developed in cooperation with industrial partners.

10 Partnerships and cooperations

10.1 European initiatives

10.1.1 FP7 & H2020 projects

BugWright2 - H2020 ICT

(Autonomous Robotic Inspection and Maintenance on Ship Hulls and Storage Tanks)

- 650 K€ for Chroma and Agora teams total 10 M€ 2020-24
- Consortium (academic partners only): CNRS/GeorgiaTech Metz (coord), INSA-Inria Lyon, LakeSide lab. (Austria), Universität Klagenfurt, Universität Trier, Universidade de Porto, Universitat de Les Illes Balears.
- The project deals with the inspection of large infrastructures conducted by multiple heterogeneous robots (aerial, ground and underwater). Chroma coordinates the Work Package 6 on multi-robot planning, led by O. Simonin.
- link: cordis.europa.eu/project/id/871260

CPS4EU - H2020 ECSEL

(European Initiative to Enable Validation for Highly Automated Safe and Secure Systems)

- 72 K€ Europe + 101 K€ PSPC for Chroma Period 2019-2022
- The CPS4EU consortium is composed of 36 members including large groups, medium enterprises, SMEs, Universities and RTOs from 5 countries (France, Germany, Spain, Italy, Hungary)
- CPS4EU aims to develop 4 key enabling technologies (computing, connectivity, sensing, cooperative systems), incorporate these CPS modules through pre-integrated architectures and design tools, instantiate these architectures in dedicated use cases from strategic application (automotive, smart grid and industry automation), and improve CPS awareness and usage for all industrial sectors.

10.2 National initiatives

10.2.1 ANR

EquipEx+ "TIRREX" (2021-30)

Participants: Olivier Simonin, Alessandro Renzaglia, Christian Laugier, Lukas Rummelhard.

Title : "Technological Infrastructure for Robotics Research of Excellence" (~ 12M€). TIRREX is led by CNRS and involves 32 laboratories. Chroma is involved in two research axes :

- "Aerial Robotics", Chroma/CITI lab. is a major partner of this axis (INSA Lyon & Inria)
- "Autonomous land robotics", Chroma/CITI lab. is a secondary partner of this axis (INSA Lyon & Inria).

ANR "MaestrIoT" (2021-2025) (Multi-Agent Trust Decision Process for the Internet of Things)

Participants: Jilles Dibangoye, Olivier Simonin.

Consortium: LITIS (coord.), Chroma/CITI, LCIS, IHF/LIMOS. The main objective of the MaestrloT project is to develop an algorithmic framework for ensuring trust in a multi-agent system handling sensors and actuators of a cyber-physical environment. Trust management has to be ensured from the perception to decision making and integrating the exchange of information between WoT devices. Total funding 536 $K \in$.

The ANR "CONCERTO" (2020-23)

Participants: Olivier Simonin, Alexandre Bonnefond.

Title : "mobilité Contrôlée et cOmmunicatioNs effiCaces dans une flottE de dRones auTo-Organisée". The project is led by Isabelle Guerin-Lassous (LIP/Inria Dante). Partners : LIP (UCBL/Inria Dante), CITI (INSA/Inria Chroma), LS2N (CNRS, Nantes), LORIA (UL, Nancy), Alerion (company in Nancy). Funding : 300K€ - (ASTRID ANR).

AI Chair "REMEMBER" (2020-23) (Chair of research and teaching in artificial intelligence)

Participants: Christian Wolf (NaverLabs europe, LIRIS/INSA Lyon), Olivier Simonin, Jilles Dibangoye.

Title : Learning Reasoning, Memory and Behavior (funding 574K€). This Chair is led by Christian Wolf (INSA Lyon/LIRIS lab.), who recently moved to NaverLabs Europe. It involves CITI/Chroma (O. Simonin, J. Dibangoye) and LIRIS/SyCoSMA (L. Matignon). The chair is co-financed by ANR, Naver Labs Europe and INSA-Lyon. Creating agents capable of high-level reasoning based on structured memory is the main topic of the AI Chair "REMEMBER". Funding one PhD in Chroma (P. Marza).

ANR JCJC "Plasma" (2019-2022)

Participants: Jilles Dibangoye.

The ANR JCJC Plasma, led by Jilles S. Dibangoye, aims at developing a general theory and algorithms with provable guarantees to treat planning and (deep) RL problems arising from the study of multiagent sequential decision-making, which may be described as Partially Observable Stochastic Games (POSG), see Figure 1. We shall contribute to the development of theoretical foundations of the fields of intelligent agents and MASs by characterizing the underlying structure of the multi-agent decision-making problems and designing scalable and error-bounded algorithms. The research group is made of four senior researchers, O. Simonin, C. Wolf (INSA Lyon), F. Charpillet (INRIA Nancy) and O. Buffet (INRIA Nancy), and two junior researchers Jilles S. Dibangoye and A. Saffidine (University of New South Whales). We plan to hire one PhD and one post-doc for two years as well as internships. We received a support for 42-months starting in March 2020 with a financial support of about 254K euros.

ANR "Delicio" (2019-2022)

Participants: Jilles Dibangoye, Olivier Simonin.

The ANR Delicio (Data and Prior, Machine Learning and Control), led by C. Wolf (INSA Lyon, LIRIS), proposes fundamental and applied research in the areas of Machine Learning and Control with applications to drone (UAV) fleet control. The consortium is made of 3 academic partners: INSA-Lyon/LIRIS, INSA-Lyon/CITI (Chroma team), University Lyon 1/LAGEPP, and ONERA. We received a support for 48-months starting in October 2019 with a financial support of about 540K euros.

ANR "HIANIC" (2018-22)

Participants: Anne Spalanzani, Manon Predhumeau, Maria Kabtoul.

The HIANIC project, led by A. Spalanzani, proposes to endow autonomous vehicles with smart behaviors (cooperation, negotiation, socially acceptable movements) that better suit complex SharedSpace situations. It will integrate models of human behaviors (pedestrian, crowds and passengers), social rules, as well as smart navigation strategies that will manage interdependent behaviors of road users and of cybercars. The consortium is made of 3 academic partners: Inria (RITS, Chroma, Pervasive Interaction teams), LIG Laboratory (Hawai team) and LS2N laboratory (ARMEN and PACCE teams).

10.2.2 Grand Defis

Grand Défi "PRISSMA" (2021-2024) ²¹

Participants: Alessandro Renzaglia, Christian Laugier, Jean-Baptiste Horel.

The project is funding 330K€ for Chroma (6.5M€ total). The PRISSMA consortium is composed of 21 French members from both industry and academia, including: UTAC (coord.), Inria (Chroma, Convecs), LNE, UGE, CEA, Navya, IRT SystemX, and others. This project aims at proposing a platform that will allow to lift the technological barriers preventing the deployment of secure AI-based systems, and to integrate all the elements necessary for the realization of the homologation activities of the autonomous vehicle and its validation in its environment for a given use case.

10.2.3 FUI Projects FUI STAR (2018 – 2021)

Participants: Andres Gomez Hernandez, Olivier Simonin, Christian Laugier.

The Project STAR is coordinated by IVECO. The academic partners of the project are Inria Grenoble-Rhône-Alpes, IFSTTAR, ISAE-Supaéro. The industrial and application partners are IVECO, Easymile, Transpolis, Transdev and Sector Groupe. The goal of the project is to build an autonomous bus that will operate on a safe lane Inria is involved in helping design situation awareness perception, especialy in special case like docking at the bus stop and handling dynamicity of any obstacle. The *IRT Nanoelec* is also involved in the project as a subcontractor, for testing the perception, decision-making, navigation and controls components developed in the project.

10.2.4 DGA/INRIA AI projects

"DYNAFLOCK" (2019-2023)

Participants: Alexandre Bonnefond, Olivier Simonin, Isabelle Guerin-Lassous (Lip/Lyon 1, Inria Dante), Vincent Dufour.

The DYNAFLOCK project, led by O. Simonin, aims to extend flocking-based decentralized control of swarm of UAVs by considering the link quality between communicating entities. The consortium is made of 2 Inria teams from Lyon : Chroma and Dante (involving Prof. I. Guerin-Lassous). The PhD student (Alexandre Bonnefond) recruited in this project aims at defining dynamic flocking models based on the link quality. In 2020, an engineer will be recruited to conduct experiments with a quadrotors platform. Funding of Dynaflock : 250 K€

²¹Grand Défi du Conseil de l'Innovation et le Ministère de la Transition Ecologique et Solidaire

10.3 Regional initiatives

WIFI-Drones project, FIL (Federation d'Informatique de Lyon), 2019-21

Participants: Isabelle Guerin-Lassous (Lip/Lyon1, Inria Dante), Olivier Simonin, Remy Grunblatt (Telecom Paris Sud).

Project between two teams of two laboratories from Lyon : DANTE (LIP) and CHROMA (CITI), entitled "Performances des communications Wi-Fi dans les réseaux de drones : une approche expérimentale", 2019-2021. Leader : I. Guerin-Lassous & O. Simonin.

The project aims to experimentally evaluate the Wireless communication in UAVs fleet scenarios. We consider the recent version of Wi-Fi based on 802.11n and 802.11 ac. Experimental measures will be used to build propagation models in order to be integrated in UAVs fleet simulations (in particular with Gazebo and NS3 simulators).

Region-funded R&D Booster "Moov-IT" project, 2020-2023

Participants: Amrita Suresh, Thomas Genevois, Christian Laugier.

The objective of the project is to develop an autonomous system to be integrated in production chains to provide modernization, flexibility and productivity, including fixed and mobile transitic systems. In that perspective, Chroma's CMCDOT framework will be adapted, extended and integrated on a mobile robot from Akeoplus, and tested in real environments.

11 Dissemination

Participants: Jilles Dibangoye, Fabrice Jumel, Christian Laugier, Agostino Martinelli, Alessandro Renzaglia, Jacques Saraydaryan, Olivier Simonin, Christine Solnon, Anne Spalanzani.

11.1 Promoting scientific activities

11.1.1 Scientific events: organisation

Member of the organizing committees

• C. Laugier co-organized in the scope of IEEE/RSJ IROS 2021, a workshop on "Perception and Navigation for Autonomous Robotics in Unstructured and Dynamic Environments" (iros2021-pnarude.github.io/index.html).

11.1.2 Scientific events: selection

Chair of conference program committees

- C. Laugier was Program Co-Chair of IEEE/RSJ IROS 2021 (Prague). He also regularly sits on the Senior Program Committee of IROS conferences.
- C. Solnon is program chair of the CP 2022 conference.

Member of the conference program committees

- J. S. Dibangoye was PC member of the NeurIPS 2021 conference.
- J. S. Dibangoye was PC member of the ICML 2021 conference.
- C. Laugier is member of the Steering Committee of the IEEE/RSJ IROS conference.
- C. Laugier is Editor (for the period 2021-2023) in the Editorial Board of the IEEE/RSJ IROS conference.
- A. Martinelli was Associate Editor for IEEE ICRA 2021.
- A. Renzaglia was Associated Editor for the IEEE IROS conference in 2021.
- A. Renzaglia was PC member of the DARS conference in 2021.
- A. Renzaglia was PC member of the ADS initiative, part of the DATE conference, in 2021.
- O. Simonin was Senior PC member of the IJCAI conference in 2021.
- O. Simonin was PC member of the ECAI conference 2021.
- O. Simonin was PC member of the AAAI conference in 2021.
- O. Simonin was PC member of the GECCO conference Swarm Intelligence Track in 2021.
- C. Solnon was PC member of the IJCAI conference in 2021.
- C. Solnon was PC member of the AAAI conference in 2021.
- C. Solnon was PC member of the ECAI conference in 2021.

Reviewer

• O. Simonin, A. Martinelli, C. Laugier and A. Renzaglia serve each year as reviewer in conferences ICRA and IROS.

11.1.3 Journal

Member of the editorial boards

- C. Solnon is Associate Editor of Annals of Mathematics and Artificial Intelligence (AMAI).
- C. Solnon is Editorial board member of Swarm Intelligence, Neural Computing and Applications, and Constraints.
- C. Laugier is Senior Editor and member of the Steering Committee of the journal IEEE Transaction on Intelligent Vehicles.
- C. Laugier is member of the Editorial Board of the journal IEEE ROBOMECH.
- O. Simonin is a member of the editorial board of the french revue of AI since 2018, named RIA till 2020 and ROIA now.

Reviewer - reviewing activities

• O. Simonin was reviewer for TAAS (ACM Transactions on Autonomous and Adaptive Systems) and Robotics and Autonomous Systems journals.

11.1.4 Invited talks

• C. Solnon gave an invited talk at 23ème édition du congrès annuel de la Société Française de Recherche Opérationnelle et d'Aide à la Décision (ROADEF)

11.1.5 Leadership within the scientific community

- C. Laugier is regularly involved in various IEEE Awards Committees and evaluation committees: Best conference paper (ICRA, IROS, ICARCV), IEEE RAS Awards (DSA, chapter award), IROS awards (Fellow, Harashima, DSA, Young Professional), European projects applications.
- C. Laugier is member of the scientific committee of the French GDR Robotics.
- C. Solnon is member of the executive committee and the scientific committee of the AI GDR (national research group).

11.1.6 Scientific expertise

- O. Simonin was a member of the committee of the Robotics ASTRID ANR project selection in 2021.
- C. Solnon was member of the Hcéres evaluation committee of the GREYC (Caen), 2021.
- C. Solnon was expert for the Automn University of the A2U Alliance (alliance between "Université du Littoral et Cote d'Opale", "Université d'Artois" and "Université de Picardie Jules Verne")
- C. Solnon was member of the scientific committee of the "Prix de thèse du GT2L", 2021

11.1.7 Research administration

• O. Simonin is member of the Inria Lyon COS (comité d'orientation scientifique du Centre).

11.2 Teaching - Supervision - Juries

Olivier Simonin:

- INSA Lyon 5th year / Master Robotics option (25 students) : AI for Robotics, Multi-Robot Systems, Robotics Projects, 90h, Resp., Telecom Dept.
- INSA Lyon 4th year / Master. : Introduction to AI, 15h (90 students), Telecom Dept.
- INSA Lyon 3rd year / Lic. : Algorithmics, 50h (100 students), L3, Resp., Telecom Dept.

Jilles S. Dibangoye :

- INSA Lyon 4th year / Master : Introduction to AI, 20h (90 students), Resp., Telecom Dept.
- INSA Lyon 3rd year / Lic. : Algorithmics, 32h, Telecom Dept.
- INSA Lyon 3rd year / Lic. & Master : Operating Systems, 56h L3 and 16h Master, Telecom Dept.
- INSA Lyon 5th year / Master : AI for Robotics 18h, Telecom Dept.

Christine Solnon :

- INSA Lyon 3rd year / Lic. : Advanced algorithms for artificial intelligence and graphs, 40h (130 students), Resp., Computer Science Dept.
- INSA Lyon 4th year / Master : Object Oriented and Agile software development, 62h (130 students), Resp., Computer Science Dept.
- INSA Lyon 5th year / Master : Fundamental Computer Science, 20h (60 students), Resp., Computer Science Dept.
- INSA Lyon 5th year / Master : Prescriptive Data Analytics, 6h (30 students), Computer Science Dept.

Fabrice Jumel :

- CPE Lyon 4-5th year / Master : Robotics option, 400h, Resp., SN Dept.
- CPE Lyon 4-5th year / Master : Robotic vision, cognitive science, HRI, deeplearning, robotic platforms, Kalman Filter, 250h., SN Dept.

Jacques Saraydaryan :

- CPE Lyon 5th year / Master : Autonomous Robot Navigation 18h, Particle Filter 12h, Robotics Middleware 16h, SN Dept.
- CPE Lyon 4-5th year / Master : Software Design and Big Data, 400h, Resp., SN Dept.
- CPE Lyon 4-5th year / Master : Software Architecture, 140h, SN Dept.
- CPE Lyon 4-5th year / Master : Introduction to Cyber Security, 48h, SN Dept.

Anne Spalanzani :

• INPG Ense3 Grenoble, Master MARS: Autonomous Robot Navigation 9h.

Agostino Martinelli:

• Master (M2R) MoSIG: Autonomous Robotics, 12h, ENSIMAG Grenoble.

Alessandro Renzaglia:

- INPG Ense3 Grenoble, Master MARS: AI and Autonomous Systems, 4h.
- INSA Lyon 5th year / Master Robotics option: Multi-Robot Systems, 2h, Telecom Dept.
- INSA Lyon 3rd year / Lic.: supervision of research initiation projects (groups of 5 students) along one semester, 15h, Telecom Dept.

11.2.1 Supervision

Phd in progress :

- Benoit Renault, Navigation coopérative et sociale de robots mobiles en environnement modifiable, O. Simonin and J. Saraydaryan.
- Edward Beeching, Large-scale automatic learning of autonomous agent behavior with structured deep reinforcement learning, C. Wolf, O. Simonin and J. Dibangoye.
- Luiz Serafim-Guardini, Conduite Automobile Autonome : Utilisation de grilles d'occupation probabilistes dynamiques pour la planification contextualisée de trajectoire d'urgence à criticité minimale, A. Spalanzani, C. Laugier, P. Martinet (Inria acentauri).
- Alexandre Bonnefond, Large-scale automatic learning of autonomous agent behavior with structured deep reinforcement learning, O. Simonin and I. Guerrin-Lassous (Inria Dante).
- Mihai Popescu, Planification multi-agents pour la patrouille d'un réseau de cibles découvertes dynamiquement, O. Simonin, A. Spalanzani, F. Valois (CITI/Inria Agora) (on break in 2020).
- Estéban Carvalho, Safe and aggressive piloting of UAVs, 2019, Ahmad Hably (Gipsa-Lab), Nicolas Marchand (Gipsa-Lab), Jilles S. Dibangoye.
- Xiao Peng, Planification sous contraintes d'une flotte de robots mobiles pour des tâches de couverture spatiale, O. Simonin, C. Solnon, European H2020 BugWright2 project funding.
- Pierre Marza, Apprentissage large-échelle d'agents autonomes capables de naviguer dans des environnements réels, C. Wolf, L. Matignon, O. Simonin, funded by Chaire IA "REMEMBER".

- Loic Rouquette, Programmation par contraintes pour la cryptanalyse symétrique, M. Minier (LO-RIA) and C. Solnon
- Romain Fontaine, Optimisation de la mobilité en ville en tenant compte des conditions de traffic, J. Dibangoye and C. Solnon
- Léon Fauste, Aide à la décision pour le choix de l'échelle lors de la relocalisation d'activités industrielles, M. Mangeot (STEEP, Inria Montbonnot), J.-Y. Courtonne (STEEP, Inria Montbonnot), and C. Solnon

11.2.2 Juries

PhD thesis :

- O. Simonin was reviewer and member of the defense committee of the PhD thesis of
 - Bruno Dato, IRIT Univ. Toulouse 3, July 9th, 2021.
 - Cristino de Souza Junior, Heudiasyc UTC, April 19th, 2021.
 - Rémi Dromnelle, ISIR Sorbonne Univ., July 8th, 2021.
 - Guilhem Buisan, LAAS INSA Toulouse, July 6th, 2021.
- C. Solnon was president of the defense committee of the PhD thesis of Clément Hénin, INSA Lyon, October, 2021.
- C. Solnon was external reviewer of the defense committee of the PhD thesis of
 - Arthur Godet, Ecole des Mines de Nantes, September, 2021;
 - Matthieu Py, Université Aix Marseille, December, 2021;
 - Gustav Bjordal, Uppsala University (Sweeden), April, 2021;
 - Lucas Groleaz, INSA Lyon, June, 2021.
- A. Spaalanzani was reviewer and member of the defense committee of the PhD thesis of
 - Fabien Grzeskowiak, Univ. Rennes 1, June 2021.
 - Guillaume Vailland, Univ. Rennes 1, Décember 2021.

11.3 Popularization

11.3.1 Articles and contents

- C. Laugier participated as a speaker in two round tables broadcast on the internet, to popularize the issues and approaches on which the concept of "Autonomous Driving" is based. These round tables were organized by IRT (Institute for Technological Research) Nanoelec and the Minalogic competitiveness cluster (respectively in Sept. 2020 and Dec. 2021).
- C. Solnon has written an article on "Where are the hard problems?" for the Tangente journal [15], 2021

12 Scientific production

12.1 Major publications

[1] G. Bono, J. Dibangoye, O. Simonin, L. Matignon and F. Pereyron. 'Solving Multi-Agent Routing Problems Using Deep Attention Mechanisms'. In: *IEEE Transactions on Intelligent Transportation Systems* (28th July 2021), pp. 1–10. DOI: 10.1109/TITS.2020.3009289. URL: https://hal.arc hives-ouvertes.fr/hal-02909132.

- [2] A. Broggi, A. Zelinsky, U. Ozguner and C. Laugier. 'Handbook of Robotics 2nd edition, Chapter 62 on "Intelligent Vehicles". In: *Handbook of Robotics 2nd Edition*. Ed. by B. Siciliano and O. Khatib. Springer Verlag, July 2016. URL: https://hal.inria.fr/hal-01260280.
- [3] Ö. Erkent, C. Wolf, C. Laugier, D. Sierra González and V. R. Cano. 'Semantic Grid Estimation with a Hybrid Bayesian and Deep Neural Network Approach'. In: *IROS 2018 - IEEE/RSJ International Conference on Intelligent Robots and Systems*. Madrid, Spain: IEEE, Oct. 2018, pp. 1–8. URL: https: //hal.inria.fr/hal-01881377.
- [4] M. Kabtoul, A. Spalanzani and P. Martinet. 'Towards Proactive Navigation: A Pedestrian-Vehicle Cooperation Based Behavioral Model'. In: 2020 IEEE International Conference on Robotics and Automation (ICRA). IEEE International Conference on Robotics and Automation Proceedings. Paris, France, May 2020, pp. 6958–6964. URL: https://hal.archives-ouvertes.fr/hal-025 09637.
- [5] A. Martinelli. 'Cooperative Visual-Inertial Odometry: Analysis of Singularities, Degeneracies and Minimal Cases'. In: *IEEE Robotics and Automation Letters* 5.2 (2020), pp. 668–675. DOI: 10.1109 /LRA.2020.2965063.URL: https://hal.inria.fr/hal-02427991.
- [6] A. Martinelli. 'Nonlinear Unknown Input Observability: Extension of the Observability Rank Condition'. In: *IEEE Transactions on Automatic Control* 64.1 (Jan. 2019), pp. 222–237. DOI: 10.110 9/TAC.2018.2798806. URL: https://hal.archives-ouvertes.fr/hal-01966303.
- [7] X. Peng, C. Solnon and O. Simonin. 'Solving the Non-Crossing MAPF with CP'. In: CP 2021 27th International Conference on Principles and Practice of Constraint Programming. LIPIcs: Leibniz International Proceedings in Informatics. Montpellier (on line), France, 25th Oct. 2021, pp. 1–17. DOI: 10.4230/LIPIcs.CP.2021.20. URL: https://hal.archives-ouvertes.fr/hal-0332 0987.
- [8] M. Prédhumeau, L. Mancheva, J. Dugdale and A. Spalanzani. 'An Agent-Based Model to Predict Pedestrians Trajectories with an Autonomous Vehicle in Shared Spaces'. In: *Proceedings of the 20th International Conference on Autonomous Agents and Multiagent Systems (AAMAS 2021)*. AAMAS 2021 - 20th International Conference on Autonomous Agents and Multiagent Systems. Online, France, 3rd May 2021, pp. 1–9. URL: https://hal.archives-ouvertes.fr/hal-03113422.
- [9] A. Renzaglia, J. Dibangoye, V. Le Doze and O. Simonin. 'A Common Optimization Framework for Multi-Robot Exploration and Coverage in 3D Environments'. In: *Journal of Intelligent and Robotic Systems* (2020). DOI: 10.1007/s10846-020-01255-4. URL: https://hal.inria.fr/hal-029 30144.
- [10] S. Zoboli, V. Andrieu, D. Astolfi, G. Casadei, J. S. Dibangoye and M. Nadri. 'Reinforcement Learning Policies With Local LQR Guarantees For Nonlinear Discrete-Time Systems'. In: 2021 60th IEEE Conference on Decision and Control (CDC). CDC 2021 - 60th IEEE Conference on Decision and Control. Texas, United States: IEEE, 13th Dec. 2021. DOI: 10.1109/CDC45484.2021.9683721. URL: https://hal.archives-ouvertes.fr/hal-03353584.

12.2 Publications of the year

International journals

- [11] G. Bono, J. Dibangoye, O. Simonin, L. Matignon and F. Pereyron. 'Solving Multi-Agent Routing Problems Using Deep Attention Mechanisms'. In: *IEEE Transactions on Intelligent Transportation Systems* (28th July 2021), pp. 1–10. DOI: 10.1109/TITS.2020.3009289. URL: https://hal.arc hives-ouvertes.fr/hal-02909132.
- [12] O. Buffet, J. Dibangoye, A. Saffidine and V. Thomas. 'Heuristic Search Value Iteration for zero-sum Stochastic Games'. In: *IEEE Transactions on Games* 13.3 (2021), pp. 1–10. DOI: 10.1109/TG.2020 .3005214. URL: https://hal.inria.fr/hal-03080314.
- [13] R. Grünblatt, I. Guérin-Lassous and O. Simonin. 'A distributed antenna orientation solution for optimizing communications in a fleet of UAVs'. In: *Computer Communications* 181 (1st Jan. 2022), pp. 102–115. DOI: 10.1016/j.comcom.2021.09.020. URL: https://hal.archives-ouverte s.fr/hal-03400498.

[14] M. Prédhumeau, A. Spalanzani and J. Dugdale. 'Pedestrian Behavior in Shared Spaces with Autonomous Vehicles: An Integrated Framework and Review'. In: *IEEE Transactions on Intelligent Vehicles* (2021), pp. 1–21. DOI: 10.1109/TIV.2021.3116436. URL: https://hal.archives-ouvertes.fr/hal-03424313.

National journals

[15] C. Solnon. 'Où sont les problèmes difficiles'. In: *Bibliothèque Tangente*. Bibliothèque Tangente Num. 75 (2021), pp. 50–53. URL: https://hal.archives-ouvertes.fr/hal-03350964.

International peer-reviewed conferences

- [16] B. Bollig, C. Di Giusto, A. Finkel, L. Laversa, E. Lozes and A. Suresh. 'A Unifying Framework for Deciding Synchronizability'. In: CONCUR 2021 - 32nd International Conference on Concurrency Theory. Paris, France, Aug. 2021, pp. 1–33. URL: https://hal.archives-ouvertes.fr/hal-0 3278370.
- [17] A. Bonnefond, O. Simonin and I. Guérin-Lassous. 'Extension of Flocking Models to Environments with Obstacles and Degraded Communications'. In: IROS 2021 - IEEE/RSJ International Conference on Intelligent Robots and Systems. Proceedings IROS 2021. Prague / Virtual, Czech Republic: IEEE, 30th July 2021, pp. 9139–9145. DOI: 10.1109/IROS51168.2021.9635944. URL: https://hal.archives-ouvertes.fr/hal-03365129.
- [18] N. Deshpande, D. Vaufreydaz and A. Spalanzani. 'Navigation In Urban Environments Amongst Pedestrians Using Multi-Objective Deep Reinforcement Learning'. In: ITSC 2021 - 24th IEEE International Conference on Intelligent Transportation Systems. Indianapolis, United States, 19th Sept. 2021, pp. 1–7. DOI: 10.1109/ITSC48978.2021.9564601. URL: https://hal.inria .fr/hal-03372856.
- [19] M. A. Diaz Zapata, Ö. Erkent and C. Laugier. 'YOLO-based Panoptic Segmentation Network'. In: COMPSAC 2021 - Intelligent and Resilient Computing for a Collaborative World 45th Anniversary Conference. Madrid, Spain, 12th July 2021, pp. 1–5. DOI: 10.1109/COMPSAC51774.2021.00170. URL: https://hal.inria.fr/hal-03283640.
- [20] Ö. Erkent, D. Sierra Gonzalez, A. Paigwar and C. Laugier. 'GridTrack: Detection and Tracking of Multiple Objects in Dynamic Occupancy Grids'. In: ICVS - International Conference on Vision Systems. Virtual Conference, Austria, 11th Oct. 2021, pp. 1–14. DOI: 10.1007/978-3-030-87156 -7_15. URL: https://hal.inria.fr/hal-03335282.
- [21] J.-B. Horel, C. Laugier, L. Marsso, R. Mateescu, L. Muller, A. Paigwar, A. Renzaglia and W. Serwe. 'Using Formal Conformance Testing to Generate Scenarios for Autonomous Vehicles'. In: DATE/ASD 2022 - Design, Automation and Test in Europe - Autonomous Systems Design. Antwerp, Belgium: IEEE, 14th Mar. 2022. URL: https://hal.inria.fr/hal-03516799.
- [22] M. Kabtoul, A. Spalanzani and P. Martinet. 'Proactive And Smooth Maneuvering For Navigation Around Pedestrians'. In: ICRA 2022 - International Conference on Robotics and Automation. Philadelphia, United States, 23rd May 2022, pp. 1–7. URL: https://hal.inria.fr/hal-035965 70.
- [23] L. Libralesso, F. Delobel, P. Lafourcade and C. Solnon. 'Automatic Generation of Declarative Models for Differential Cryptanalysis'. In: CP 2021 - 27th International Conference on Principles and Practice of Constraint Programming. LIPIcs–Leibniz International Proceedings in Informatics. Montpellier, France, 25th Oct. 2021. DOI: 10.4230/LIPIcs.CP.2021.19. URL: https://hal.ar chives-ouvertes.fr/hal-03320980.
- [24] A. Paigwar, D. Sierra-Gonzalez, Ö. Erkent and C. Laugier. 'Frustum-PointPillars: A Multi-Stage Approach for 3D Object Detection using RGB Camera and LiDAR'. In: 2021 IEEE/CVF International Conference on Computer Vision Workshops (ICCVW). 2nd Autonomous Vehicle Vision (AVVision) Workshop - ICCV 2021. California, United States, 17th Oct. 2021, pp. 1–9. DOI: 10.1109/ICCVW54 120.2021.00327. URL: https://hal.archives-ouvertes.fr/hal-03354114.

- [25] U. Patil, A. Renzaglia, A. Paigwar and C. Laugier. 'Real-time Collision Risk Estimation based on Stochastic Reachability Spaces'. In: ICAR 2021 - International Conference on Advanced Robotics. Ljubljana, Slovenia, 6th Dec. 2021, pp. 1–6. DOI: 10.1109/ICAR53236.2021.9659485.URL: https://hal.inria.fr/hal-03416222.
- [26] X. Peng, C. Solnon and O. Simonin. 'Solving the Non-Crossing MAPF with CP'. In: CP 2021 27th International Conference on Principles and Practice of Constraint Programming. LIPIcs: Leibniz International Proceedings in Informatics. Montpellier (on line), France, 25th Oct. 2021, pp. 1–17. DOI: 10.4230/LIPIcs.CP.2021.20. URL: https://hal.archives-ouvertes.fr/hal-0332 0987.
- [27] M. Prédhumeau, L. Mancheva, J. Dugdale and A. Spalanzani. 'An Agent-Based Model to Predict Pedestrians Trajectories with an Autonomous Vehicle in Shared Spaces'. In: *Proceedings of the 20th International Conference on Autonomous Agents and Multiagent Systems (AAMAS 2021)*. AAMAS 2021 - 20th International Conference on Autonomous Agents and Multiagent Systems. Online, France, 3rd May 2021, pp. 1–9. URL: https://hal.archives-ouvertes.fr/hal-03113422.
- [28] O. Rifki, T. Garaix and C. Solnon. 'An asymptotic approximation of the traveling salesman problem with uniform non-overlapping time windows'. In: CASE 2021 - IEEE 17th International Conference on Automation Science and Engineering. Lyon, France: IEEE, Aug. 2021, pp. 1–6. DOI: 10.1109 /CASE49439.2021.9551615. URL: https://hal.archives-ouvertes.fr/hal-03270043.
- [29] A. Tomy, A. Paigwar, K. S. Mann, A. Renzaglia and C. Laugier. 'Fusing Event-based and RGB camera for Robust Object Detection in Adverse Conditions'. In: 2022 IEEE International Conference on Robotics and Automation (ICRA 2022). 2022 IEEE International Conference on Robotics and Automation (ICRA 2022). Philadelphia, United States: IEEE, 23rd May 2022. URL: https://hal.a rchives-ouvertes.fr/hal-03591717.
- [30] S. Zoboli, V. Andrieu, D. Astolfi, G. Casadei, J. S. Dibangoye and M. Nadri. 'Reinforcement Learning Policies With Local LQR Guarantees For Nonlinear Discrete-Time Systems'. In: 2021 60th IEEE Conference on Decision and Control (CDC). CDC 2021 - 60th IEEE Conference on Decision and Control. Texas, United States: IEEE, 13th Dec. 2021. DOI: 10.1109/CDC45484.2021.9683721. URL: https://hal.archives-ouvertes.fr/hal-03353584.

National peer-reviewed Conferences

- [31] A. Bonnefond, O. Simonin and I. Guérin-Lassous. 'Extension des Modèles de Flocking aux Environnements avec Obstacles et Communications Dégradées'. In: JFSMA 2021: 29èmes Journées Francophones sur les Systèmes Multi-Agents. Proceedings JFSMA 2021. Bordeaux, France, 28th June 2021. URL: https://hal.archives-ouvertes.fr/hal-03369148.
- [32] J.-Y. Courtonne, M. Boissier, A. Borthomieu, L. Fauste, V. Jost, E. Krieger, G. Mandil, M. Mangeot, O. Mauviel, C. Solnon and P. Sturm. 'Des outils numériques d'aide à la décision pour la conception et l'évaluation participative d'organisations alternatives de l'économie'. In: ROADEF 2022 - 23ème congrès annuel de la Société Française de Recherche Opérationnelle et d'Aide à la Décision. Villeurbanne - Lyon, France, 23rd Feb. 2022, pp. 1–2. URL: https://hal.archives-ouvertes .fr/hal-03595273.
- [33] A. Delage, O. Buffet and J. Dibangoye. 'HSVI pour zs-POSG usant de propriétés de convexité, concavité, et Lipschitz-continuité'. In: JFPDA 2021 - Journées Francophones Planification, Décision et Apprentissage. Bordeaux (virtuel), France, 30th June 2021, pp. 1–14. URL: https://hal.inria .fr/hal-03523951.
- [34] A. Delage, O. Buffet and J. Dibangoye. 'Max-Min Optimization for Lipschitz-Continuous Functions'. In: ROADEF 2022 - 23ème congrès annuel de la Société Française de Recherche Opérationnelle et d'Aide à la Décision. Villeurbanne - Lyon, France, 23rd Feb. 2022, pp. 1–2. URL: https://hal.ar chives-ouvertes.fr/hal-03595326.

Conferences without proceedings

- [35] L. Fauste. 'Support for the choice of geographic scale in the manufacturing industry through constrained optimization'. In: 23ème congrès annuel de la Société Française de Recherche Opérationnelle et d'Aide à la Décision. Lyon, France, 23rd Feb. 2022, pp. 1–2. URL: https://hal.archi ves-ouvertes.fr/hal-03560468.
- [36] C. Laugier. 'Combining Bayesian and AI approaches for Autonomous Driving'. In: IROS 2021 -IEEE/RSJ International Conference on Intelligent Robots and Systems - Workshop "Perception and Navigation for Autonomous Robotics in Unstructured and Dynamic Environments". Prague, Czech Republic: IEEE, 27th Sept. 2021. URL: https://hal.inria.fr/hal-03518232.
- [37] C. Laugier. 'The challenge of on-board Perception and Decision-making for Autonomous Driving in Mixed traffic conditions'. In: IROS 2021 - IEEE/RSJ International Conference on Intelligent Robots and Systems - Interactive session on "Future advances and research directions for autonomous robotics". Prague, Czech Republic: IEEE, 27th Sept. 2021. URL: https://hal.inria.f r/hal-03518473.

Doctoral dissertations and habilitation theses

- [38] R. Grünblatt. 'From WiFi Performance Evaluation to Controlled Mobility in Drone Networks'. Université Claude Bernard Lyon 1, 8th Jan. 2021. URL: https://hal.inria.fr/tel-03126953.
- [39] M. Kabtoul. 'Proactive and social navigation of autonomous vehicles in shared spaces'. Universite Grenoble Alpes, 2nd Dec. 2021. URL: https://hal.inria.fr/tel-03515635.
- [40] M. Prédhumeau. 'Modelling and simulation of realistic pedestrian behaviour in a shared space with an autonomous vehicle'. Université Grenoble Alpes [2020-....], 13th Dec. 2021. URL: https://hal.archives-ouvertes.fr/tel-03518751.

Reports & preprints

- [41] R. Asghar and C. Laugier. System Architecture for Autonomous Driving on Route du Bray. Inria Grenoble - Rhône-Alpes; Inria Chroma, 12th Feb. 2021. URL: https://hal.inria.fr/hal-031 39772.
- [42] E. Beeching, M. Peter, P. Marcotte, J. Debangoye, O. Simonin, J. Romoff and C. Wolf. Graph augmented Deep Reinforcement Learning in the GameRLand3D environment. 20th Dec. 2021. URL: https://hal.inria.fr/hal-03494852.
- [43] A. Delage, O. Buffet and J. Dibangoye. *HSVI fo zs-POSGs using Concavity, Convexity and Lipschitz Properties.* 25th Oct. 2021. URL: https://hal.inria.fr/hal-03523399.
- [44] C. Laugier. *Bayesian & AI driven Embedded Perception and Decision-making. Application to Autonomous Navigation in Complex, Dynamic, Uncertain and Human-populated Environments.Synoptic of Research Activity, Period 2004-20 and beyond.* INRIA Grenoble - Rhone-Alpes; LIG (Laboratoire informatique de Grenoble), 20th Feb. 2021. URL: https://hal.inria.fr/hal-03147594.

Other scientific publications

[45] A. Tomy, A. Paigwar, A. Renzaglia and C. Laugier. 'STADIE-Net: Stagewise Disparity Estimation from Stereo Event-based Cameras'. In: Conference on Computer Vision and Pattern Recognition, Workshop on Event-based Vision (CVPRW), 2021. Nashville, United States, 9th Dec. 2021, pp. 1–4. URL: https://hal.inria.fr/hal-03368215.

12.3 Other

Scientific popularization

[46] C. Laugier. 'La sécurité du véhicule autonome: technologies, enjeux et perspectives'. In: IRT Nanoelec 2021 - Annual Meeting Nanoelec Institut de recherche technologique. Grenoble, France, 10th Nov. 2021. URL: https://hal.inria.fr/hal-03518175.

12.4 Cited publications

- [47] R. Asghar, M. Garzón, J. Lussereau and C. Laugier. 'Vehicle Localization Based on Visual Lane Marking and Topological Map Matching'. In: *ICRA 2020 - IEEE International Conference on Robotics and Automation*. Paris, France: IEEE, May 2020, pp. 258–264. DOI: 10.1109/ICRA40945.2020.9 197543. URL: https://hal.inria.fr/hal-03043594.
- [48] M. Barbier. 'Crossing of Road Intersections: Decision-Making Under Uncertainty for Autonomous Vehicles'. Theses. Comue Université Grenoble Alpes, Dec. 2019. URL: https://hal.inria.fr/t el-02424655.
- [49] M. Barbier, J. Ibañez-Guzmán, C. Laugier and O. Simonin. 'Validation Framework Applied to the Decision-Making Process for an Autonomous Vehicle Crossing Road Intersections'. In: *Validation and Verification of Automated Systems*. Springer International Publishing, Nov. 2020, pp. 179–205. DOI: 10.1007/978-3-030-14628-3_15. URL: https://hal.inria.fr/hal-02424651.
- [50] M. Barbier, A. Renzaglia, J. Quilbeuf, L. Rummelhard, A. Paigwar, C. Laugier, A. Legay, J. Ibañez-Guzmán and O. Simonin. 'Validation of Perception and Decision-Making Systems for Autonomous Driving via Statistical Model Checking'. In: *IV 2019 30th IEEE Intelligent Vehicles Symposium*. Paris, France: IEEE, June 2019, pp. 252–259. DOI: 10.1109/IVS.2019.8813793. URL: https://h al.inria.fr/hal-02127889.
- [51] E. Beeching, J. Dibangoye, O. Simonin and C. Wolf. 'EgoMap: Projective mapping and structured egocentric memory for Deep RL'. In: ECML-PKDD 2020 - European Conference on Machine Learning and Principles and Practice of Knowledge Discovery in Databases. https://arxiv.org /abs/2002.02286.ghent, Belgium, Sept. 2020, pp. 1–12. URL: https://hal.archives-ouvert es.fr/hal-02864146.
- [52] E. Beeching, J. Dibangoye, O. Simonin and C. Wolf. 'Learning to plan with uncertain topological maps'. In: *ECCV 2020 - 16th European Conference on Computer Vision*. Glasgow, United Kingdom, Aug. 2020, pp. 1–24. URL: https://hal.inria.fr/hal-02933641.
- [53] E. Beeching, C. Wolf, J. Dibangoye and O. Simonin. 'Deep Reinforcement Learning on a Budget: 3D Control and Reasoning Without a Supercomputer'. In: *ICPR 2020 - 25th International Conference on Pattern Recognition*. Milan, Italy, Dec. 2020, pp. 1–16. URL: https://hal.inria.fr/hal-02 934130.
- [54] R. E. Bellman. Dynamic Programming. Dover Publications, Incorporated, 1957.
- [55] G. Bono. 'Deep multi-agent reinforcement learning for dynamic and stochastic vehicle routing problems'. Theses. Université de Lyon, Oct. 2020. URL: https://tel.archives-ouvertes.fr /tel-03098433.
- [56] L. Briñon Arranz, A. Renzaglia and L. Schenato. 'Multi-Robot Symmetric Formations for Gradient and Hessian Estimation with Application to Source Seeking'. In: *IEEE Transactions on Robotics* 35.3 (June 2019), pp. 782–789. DOI: 10.1109/TR0.2019.2895509. URL: https://hal.inria.f r/hal-01991153.
- [57] O. Buffet, J. Dibangoye, A. Delage, A. Saffidine and V. Thomas. 'On Bellman's Optimality Principle for zs-POSGs'. https://arxiv.org/abs/2006.16395v1 - working paper or preprint. Dec. 2020. URL: https://hal.inria.fr/hal-03080287.
- [58] O. Buffet, J. Dibangoye, A. Delage, A. Saffidine and V. Thomas. 'Sur le principe d'optimalité de Bellman pour les zs-POSG'. In: *JFPDA 2020 - Journées Francophones sur la Planification, la Décision et l'Apprentissagepour la conduite de systèmes*. Angers (virtuel), France, June 2020, pp. 1–3. URL: https://hal.inria.fr/hal-03081320.
- [59] H. Caesar, V. Bankiti, A. H. Lang, S. Vora, V. E. Liong, Q. Xu, A. Krishnan, Y. Pan, G. Baldan and O. Beijbom. 'nuscenes: A multimodal dataset for autonomous driving'. In: *Proceedings of the IEEE/CVF conference on computer vision and pattern recognition*. 2020, pp. 11621–11631.
- [60] J. Civera, D. Galvez-Lopez, L. Riazuelo, J. D. Tardós and J. M. M. Montiel. 'Towards semantic SLAM using a monocular camera'. In: *IROS*. 2011.

- [61] M. Cordts, M. Omran, S. Ramos, T. Rehfeld, M. Enzweiler, R. Benenson, U. Franke, S. Roth and B. Schiele. 'The cityscapes dataset for semantic urban scene understanding'. In: *Proceedings of the IEEE conference on computer vision and pattern recognition*. 2016, pp. 3213–3223.
- [62] M. A. Diaz-Zapata, Ö. Erkent and C. Laugier. 'Instance Segmentation with Unsupervised Adaptation to Different Domains for Autonomous Vehicles'. In: *ICARCV 2020 - 16th International Conference on Control, Automation, Robotics and Vision*. Shenzen, China, Dec. 2020, pp. 1–7. URL: https://hal.inria.fr/hal-03041432.
- [63] J. S. Dibangoye, C. Amato, O. Buffet and F. Charpillet. 'Optimally Solving Dec-POMDPs as Continuous-State MDPs'. In: *Journal of Artificial Intelligence Research* 55 (Feb. 2016), pp. 443–497. DOI: 10.161 3/jair.4623. URL: https://hal.inria.fr/hal-01279444.
- [64] J. S. Dibangoye and O. Buffet. 'Learning to Act in Decentralized Partially Observable MDPs'. In: *ICML 2018 - 35th International Conference on Machine Learning*. Vol. 80. Proceedings of Machine Learning Research. Stockholm, Sweden: PMLR, 2018, pp. 1233–1242.
- [65] Ö. Erkent and C. Laugier. 'Semantic Segmentation with Unsupervised Domain Adaptation Under Varying Weather Conditions for Autonomous Vehicles'. In: *IEEE Robotics and Automation Letters* (Mar. 2020), pp. 1–8. DOI: 10.1109/LRA.2020.2978666. URL: https://hal.inria.fr/hal-02 502457.
- [66] Ö. Erkent, C. Wolf and C. Laugier. 'End-to-End Learning of Semantic Grid Estimation Deep Neural Network with Occupancy Grids'. In: *Unmanned systems* 7.3 (July 2019), pp. 171–181. DOI: 10.1142/S2301385019410036. URL: https://hal.archives-ouvertes.fr/hal-02302533.
- [67] Ö. Erkent, C. Wolf and C. Laugier. 'Semantic Grid Estimation with Occupancy Grids and Semantic Segmentation Networks'. In: *ICARCV 2018 - 15th International Conference on Control, Automation, Robotics and Vision*. Singapore, Singapore, Nov. 2018, pp. 1–6. URL: https://hal.inria.fr/ha 1-01933939.
- [68] Ö. Erkent, C. Wolf, C. Laugier, D. Sierra González and V. R. Cano. 'Semantic Grid Estimation with a Hybrid Bayesian and Deep Neural Network Approach'. In: *IROS 2018 - IEEE/RSJ International Conference on Intelligent Robots and Systems*. Madrid, Spain: IEEE, Oct. 2018, pp. 1–8. URL: https: //hal.inria.fr/hal-01881377.
- [69] M. Fehr, O. Buffet, V. Thomas and J. Dibangoye. 'ρ-POMDPs have Lipschitz-Continuous ε-Optimal Value Functions'. In: NIPS 2018 - Thirty-second Conference on Neural Information Processing Systems. Montréal, Canada, Dec. 2018. URL: https://hal.inria.fr/hal-01903685.
- [70] R. Fontaine, C. Solnon and J. Dibangoye. 'Approche hybride de résolution pour le Time-Dependent Traveling Salesman Problem with Time Windows'. In: 23ème congrès annuel de la Société Française de Recherche Opérationnelle et d'Aide à la Décision. INSA Lyon. Villeurbanne - Lyon, France, Feb. 2022. URL: https://hal.archives-ouvertes.fr/hal-03595249.
- [71] F. Jumel, J. Saraydaryan, R. Leber, L. Matignon, E. Lombardi, C. Wolf and O. Simonin. 'Context Aware Robot Architecture, Application to the RoboCup@Home Challenge'. In: *RoboCup symposium*. Montreal, Canada, June 2018, pp. 1–12. URL: https://hal.archives-ouvertes.fr/hal -01832613.
- [72] F. Jumel, J. Saraydaryan and O. Simonin. 'Mapping likelihood of encountering humans: application to path planning in crowded environment'. In: *The European Conference on Mobile Robotics* (*ECMR*). Proceedings of ECMR 2017. Paris, France, Sept. 2017. URL: https://hal.archives-ou vertes.fr/hal-01588815.
- [73] M. Kabtoul, P. Martinet and A. Spalanzani. 'Proactive Longitudinal Velocity Control In Pedestrians-Vehicle Interaction Scenarios'. In: ITSC 2020 - 23rd IEEE International Conference on Intelligent Transportation Systems. Rhodes, Greece: IEEE, Sept. 2020, pp. 1–6. URL: https://hal.inria.fr /hal-02944369.
- [74] M. Kabtoul, A. Spalanzani and P. Martinet. 'Towards Proactive Navigation: A Pedestrian-Vehicle Cooperation Based Behavioral Model'. In: *ICRA 2020 - IEEE International Conference on Robotics and Automation*. IEEE International Conference on Robotics and Automation Proceedings. Paris, France, May 2020, pp. 6958–6964. URL: https://hal.archives-ouvertes.fr/hal-02509637.

- [75] J. Kaiser, A. Martinelli, F. Fontana and D. Scaramuzza. 'Simultaneous State Initialization and Gyroscope Bias Calibration in Visual Inertial aided Navigation'. In: *IEEE Robotics and Automation Letters* (Jan. 2016). URL: https://hal.archives-ouvertes.fr/hal-01423550.
- [76] C. Laugier. 'A journey in the history of Automated Driving'. In: *IROS 2019 IEEE/RSJ International Conference on Intelligent Robots and Systems*. Invited Pionneer's talk at IEEE/RSJ IROS 2019. Macau, China: IEEE, Nov. 2019, pp. 1–27. URL: https://hal.inria.fr/hal-02428196.
- [77] C. Laugier. 'Dynamic Traffic Scene Understanding using Bayesian Sensor Fusion and Motion Prediction'. In: ECCV 2018 - Workshop on Vision-based Navigation for Autonomous Driving. Munich, Germany, Sept. 2018, pp. 1–35. URL: https://hal.inria.fr/hal-01968786.
- [78] C. Laugier. 'Impact of AI on Autonomous Driving'. In: WRC 2019 WRC 2019 IEEE World Robot Conference. Beijing, China: IEEE, Aug. 2019, pp. 1–27. URL: https://hal.inria.fr/hal-02429 111.
- [79] S. M. LaValle. *Planning Algorithms*. Available at http://planning.cs.uiuc.edu/. Cambridge, U.K.: Cambridge University Press, 2006.
- [80] P. Ledent, A. Paigwar, A. Renzaglia, R. Mateescu and C. Laugier. 'Formal Validation of Probabilistic Collision Risk Estimation for Autonomous Driving'. In: CIS-RAM 2019 - 9th IEEE International Conference on Cybernetics and Intelligent Systems (CIS) Robotics, Automation and Mechatronics (RAM). Bangkok, Thailand: IEEE, Nov. 2019, pp. 1–6. URL: https://hal.inria.fr/hal-023555 51.
- [81] A. Martinelli. 'Nonlinear Unknown Input Observability: Extension of the Observability Rank Condition'. In: *IEEE Transactions on Automatic Control, in Press* (2019).
- [82] A. Martinelli, A. Oliva and B. Mourrain. 'Cooperative Visual-Inertial Sensor Fusion: the Analytic Solution'. In: *IEEE Robotics and Automation Letters, in Press* 4.2 (2019).
- [83] A. Martinelli. 'Closed-form solution of visual-inertial structure from motion'. In: *International Journal of Computer Vision* 106.2 (Jan. 2014), pp. 138–152.
- [84] A. Martinelli. 'Cooperative Visual-Inertial Odometry: Analysis of Singularities, Degeneracies and Minimal Cases'. In: *IEEE Robotics and Automation Letters* 5.2 (2020), pp. 668–675. DOI: 10.1109 /LRA.2020.2965063.URL: https://hal.inria.fr/hal-02427991.
- [85] A. Martinelli. 'Nonlinear Unknown Input Observability and Unknown Input Reconstruction: The General Analytical Solution'. In: *arXiv preprint arXiv:2201.07610* (2022).
- [86] A. Martinelli. Observability: A New Theory Based on the Group of Invariance. Society for Industrial and Applied Mathematics - SIAM, June 2020, pp. 1–259. DOI: 10.1137/1.9781611976250. URL: https://hal.inria.fr/hal-03175917.
- [87] A. Martinelli. 'Vision and IMU Data Fusion: Closed-Form Solutions for Attitude, Speed, Absolute Scale and Bias Determination'. English. In: *IEEE Transactions on Robotics* 28.1 (July 2011), pp. 44– 60. URL: http://hal.archives-ouvertes.fr/hal-00743262.
- [88] A. Martinelli, A. Renzaglia and A. Oliva. 'Cooperative Visual-Inertial Sensor Fusion: Fundamental Equations and State Determination in Closed-Form'. In: *Autonomous Robots* (2019), pp. 1–19. DOI: 10.1007/s10514-019-09841-8. URL: https://hal.inria.fr/hal-02013869.
- [89] L. Matignon and O. Simonin. 'Multi-Robot Simultaneous Coverage and Mapping of Complex Scene - Comparison of Different Strategies'. In: AAMAS 2018 - 17th International Conference on Autonomous Agents and Multiagent Systems - Robotics Track. Ed. by M. Dastani, G. Sukthankar, E. Andre and S. Koenig. Stockholm, Sweden: ACM, July 2018, pp. 559–567. URL: https://hal.ar chives-ouvertes.fr/hal-01726120.
- [90] R. Olfati-Saber. 'Flocking for multi-agent dynamic systems: algorithms and theory'. In: *IEEE Transactions on Automatic Control* 51.3 (2006), pp. 401–420. DOI: 10.1109/TAC.2005.864190.
- [91] A. Paigwar, E. Baranov, A. Renzaglia, C. Laugier and A. Legay. 'Probabilistic Collision Risk Estimation for Autonomous Driving: Validation via Statistical Model Checking'. In: *IV 2020 – 31st IEEE Intelligent Vehicles Symposium*. Las Vegas, NV, United States, Oct. 2020, pp. 1–7. URL: https://ha l.inria.fr/hal-02696444.

- [92] A. Paigwar, Ö. Erkent, D. Sierra González and C. Laugier. 'GndNet: Fast Ground Plane Estimation and Point Cloud Segmentation for Autonomous Vehicles'. In: *IROS 2020 - IEEE/RSJ International Conference on Intelligent Robots and Systems*. Las Vegas, NV, United States: IEEE, Oct. 2020, pp. 2150–2156. DOI: 10.1109/IROS45743.2020.9340979. URL: https://hal.inria.fr/hal-02927350.
- [93] A. Paigwar, Ö. Erkent, C. Wolf and C. Laugier. 'Attentional PointNet for 3D-Object Detection in Point Clouds'. In: *CVPR 2019 - Workshop on Autonomous driving*. Long Beach, California, United States, June 2019, pp. 1–10. URL: https://hal.inria.fr/hal-02156555.
- [94] X. PENG, O. Simonin and C. Solnon. 'Solving the Non-Crossing MAPF for non point-sized robots'. In: 23ème congrès annuel de la Société Française de Recherche Opérationnelle et d'Aide à la Décision. INSA Lyon. Villeurbanne - Lyon, France, Feb. 2022. URL: https://hal.archives-ouvertes.fr /hal-03595416.
- [95] M. Prédhumeau, J. Dugdale and A. Spalanzani. 'Adapting the Social Force Model for Low Density Crowds in Open Environments'. In: 15th Social Simulation Conference. Mainz, Germany, Sept. 2019. URL: https://hal.archives-ouvertes.fr/hal-02194735.
- [96] M. Prédhumeau, J. Dugdale and A. Spalanzani. 'Modeling and Simulating Pedestrian Social Group Behavior with Heterogeneous Social Relationships'. In: SCS 2020 - Spring Simulation Conference. Virtual event, United States, May 2020. URL: https://hal.archives-ouvertes.fr/hal-0251 4963.
- [97] B. Renault, J. Saraydaryan and O. Simonin. 'Modeling a Social Placement Cost to Extend Navigation Among Movable Obstacles (NAMO) Algorithms'. In: *IROS 2020 - IEEE/RSJ International Conference on Intelligent Robots and Systems*. DOI is not yet properly functionnal, go to IEEEXplore directly : https://ieeexplore.ieee.org/abstract/document/9340892. Las Vegas, United States, Oct. 2020, pp. 11345–11351. DOI: 10.1109/IROS45743.2020.9340892. URL: https://hal.archives-ou vertes.fr/hal-02912925.
- [98] A. Renzaglia and L. Briñon Arranz. 'Search and Localization of a Weak Source with a Multi-Robot Formation'. In: *Journal of Intelligent and Robotic Systems* 97.3 (2020), pp. 623–634. DOI: 10.1007 /s10846-019-01014-0. URL: https://hal.inria.fr/hal-02068180.
- [99] A. Renzaglia, J. Dibangoye, V. Le Doze and O. Simonin. 'A Common Optimization Framework for Multi-Robot Exploration and Coverage in 3D Environments'. In: *Journal of Intelligent and Robotic Systems* (2020). DOI: 10.1007/s10846-020-01255-4. URL: https://hal.inria.fr/hal-029 30144.
- [100] A. Renzaglia, J. Dibangoye, V. Le Doze and O. Simonin. 'Combining Stochastic Optimization and Frontiers for Aerial Multi-Robot Exploration of 3D Terrains'. In: IROS 2019 - IEEE/RSJ International Conference on Intelligent Robots and Systems. Macau, China, Nov. 2019. URL: https://hal.inri a.fr/hal-02164806.
- [101] L. Rummelhard, A. Nègre and C. Laugier. 'Conditional Monte Carlo Dense Occupancy Tracker'. In: 18th IEEE International Conference on Intelligent Transportation Systems. Las Palmas, Spain, Sept. 2015. URL: https://hal.inria.fr/hal-01205298.
- [102] J. Saraydaryan, F. Jumel and O. Simonin. 'Navigation in Human Flows: Planning with Adaptive Motion Grid'. In: *IROS Workshop CrowdNav*. Paris, France, Oct. 2018. URL: https://hal.archiv es-ouvertes.fr/hal-03196208.
- [103] J. Saraydaryan, R. Leber and F. Jumel. 'People management framework using a 2D camera for human-robot social interactions'. In: *RoboCup 2019 - 23rd Annual RoboCup International Symposium*. Robocup 2019: Robot World Cup XXIII. Sydney, Australia, July 2019, pp. 1–13. URL: https: //hal.archives-ouvertes.fr/hal-02318916.
- [104] L. A. Serafim Guardini, A. Spalanzani, C. Laugier, P. Martinet, A.-L. Do and T. Hermitte. 'Employing Severity of Injury to Contextualize Complex Risk Mitigation Scenarios'. In: *IV 2020 – 31st IEEE Intelligent Vehicles Symposium*. Las Vegas / Virtual, United States: IEEE, Oct. 2020, pp. 1–7. URL: https://hal.inria.fr/hal-02945325.

- [105] V. Shlenskii. 'Domain adaptation for cross-sensor 3D object detection on point-clouds'. MA thesis. Universite Grenoble Alpes, Aug. 2020. URL: https://hal.inria.fr/hal-03483401.
- [106] D. Sierra Gonzalez. 'Towards Human-Like Prediction and Decision-Making for Automated Vehicles in Highway Scenarios'. Theses. Université Grenoble Alpes, Apr. 2019. URL: https://tel.archiv es-ouvertes.fr/tel-02184362.
- [107] D. Sierra González, Ö. Erkent, V. Romero-Cano, J. Dibangoye and C. Laugier. 'Modeling Driver Behavior From Demonstrations in Dynamic Environments Using Spatiotemporal Lattices'. In: *ICRA 2018 - Proceedings of the 2018 IEEE International Conference on Robotics and Automation*. Brisbane, Australia, May 2018, pp. 3384–3390. DOI: 10.1109/ICRA.2018.8460208. URL: https: //hal.inria.fr/hal-01729960.
- [108] D. Sierra González, M. Garzón, J. Dibangoye and C. Laugier. 'Human-Like Decision-Making for Automated Driving in Highways'. In: ITSC 2019 - 22nd IEEE International Conference on Intelligent Transportation Systems. Auckland, New Zealand, Oct. 2019, pp. 1–8. URL: https://hal.inria.f r/hal-02188235.
- [109] D. Sierra González, A. Paigwar, Ö. Erkent, J. S. Dibangoye and C. Laugier. 'Leveraging Dynamic Occupancy Grids for 3D Object Detection in Point Clouds'. In: *ICARCV 2020 - 16th IEEE International Conference on Control, Automation, Robotics and Vision*. Shenzhen, China: IEEE, Dec. 2020, pp. 1–6. URL: https://hal.inria.fr/hal-03044979.
- [110] K. Tateno, F. Tombari, I. Laina and N. Navab. 'CNN-SLAM: Real-time dense monocular SLAM with learned depth prediction'. In: *CVPR*. 2017.
- [111] S. Telen, B. Mourrain and M. Van Barel. 'Solving Polynomial Systems via a Stabilized Representation of Quotient Algebras'. In: *SIAM Journal on Matrix Analysis and Applications* 39.3 (Oct. 2018), pp. 1421–1447. DOI: 10.1137/17M1162433. URL: https://hal.inria.fr/hal-01630425.
- [112] G. Vásárhelyi, C. Virágh, G. Somorjai, T. Nepusz, A. Eiben and T. Vicsek. 'Optimized flocking of autonomous drones in confined environments'. In: *Science Robotics* 3 (2018), pp. 2470–2476.
- [113] P. Vasishta, D. Vaufreydaz and A. Spalanzani. 'Building Prior Knowledge: A Markov Based Pedestrian Prediction Model Using Urban Environmental Data'. In: *ICARCV 2018 - 15th International Conference on Control, Automation, Robotics and Vision*. Singapore, Singapore, Nov. 2018, pp. 1– 12.
- [114] J. Von Neumann and O. Morgenstern. Theory of Games and Economic Behavior. Princeton University Press, 1944.
- [115] J. Von Neumann and O. Morgenstern. *Theory of games and economic behavior*. Princeton University Press, 2007.
- [116] X. Wang, R. Zhang, T. Kong, L. Li and C. Shen. 'Solov2: Dynamic and fast instance segmentation'. In: *Advances in Neural information processing systems* 33 (2020), pp. 17721–17732.
- [117] Y. Xie, J. S. Dibangoye and O. Buffet. 'Optimally Solving Two-Agent Decentralized POMDPs Under One-Sided Information Sharing'. In: *ICML 2020 - 37th International Conference on Machine Learning*. Vienne / Virtual, Austria, July 2020, pp. 1–10. URL: https://hal.inria.fr/hal-0308 0192.
- [118] C. Yang, A. Renzaglia, A. Paigwar, C. Laugier and D. Wang. 'Driving Behavior Assessment and Anomaly Detection for Intelligent Vehicles'. In: CIS-RAM 2019 - 9th IEEE International Conference on Cybernetics and Intelligent Systems (CIS) Robotics, Automation and Mechatronics (RAM). Bangkok, Thailand, Nov. 2019, pp. 1–6. URL: https://hal.inria.fr/hal-02355809.